

Broomfield Neighbourhood Plan

Site Options and Assessment

Broomfield Parish Council

February 2020

Quality information

Prepared by	Checked by	Verified by	Approved by
Tim Fearn	Una McGaughrin	Una McGaughrin	Una McGaughrin
Senior Planner	Associate Director	Associate Director	Associate Director

Revision History

Revision	Revision date	Details	Authorized	Name	Position
V1	09.12.19	Draft review	UM	Una McGaughrin	Associate Director
V2	20.01.20	Group review	JB	John Blake	Chair, Broomfield Parish Council
V3	16.01.20	Final draft	TF	Tim Fearn	Senior Planner
V4	07.02.20	Final	JW	John Wilkinson	Neighbourhood Planning Officer, Locality

Prepared for:

Broomfield Parish Council

Prepared by:

Tim Fearn Senior Planner

AECOM Limited Aldgate Tower 2 Leman Street London E1 8FA United Kingdom aecom.com

© 2020 AECOM Limited. All Rights Reserved.

This document has been prepared by AECOM Limited ("AECOM") for sole use of our client (the "Client") in accordance with generally accepted consultancy principles, the budget for fees and the terms of reference agreed between AECOM and the Client. Any information provided by third parties and referred to herein has not been checked or verified by AECOM, unless otherwise expressly stated in the document. No third party may rely upon this document without the prior and express written agreement of AECOM.

Disclaimer

This document is intended to aid the preparation of the Neighbourhood Development Plan (NP) and can be used to guide decision making, and, if the Qualifying Body (QB) chooses, as evidence to support draft Neighbourhood Plan policies. It is not a neighbourhood plan policy document. It is a 'snapshot' in time and may become superseded by more recent information. The QB is not bound to accept its conclusions. If landowners or any other party can demonstrate that any of the evidence presented herein is inaccurate or out of date, such evidence can be presented to the QB at the consultation stage. Where evidence is presented that conflicts with this report, the QB should seek advice from the Local Planning Authority in deciding how to take new information into account in the draft Neighbourhood Plan. An explanation and justification for all decision making should be documented and submitted with the draft Neighbourhood Plan, together with supporting evidence.

Table of Contents

1.	Executive Summary	. 5
2.	Introduction	.6
Backgr	ound	6
3.	Methodology	.8
Task 1:	Identify Sites to be included in the Assessment	
Task 2:	Gathering Information for Site Assessments	8
Task 3:	Site Assessment	9
Task 4:	Consolidation of Results	9
Task 5:	Indicative Housing Capacity	9
4.	Policy Context	10
Plannir	ng Policy	.11
Nationa	al Planning Policy Framework (2019)	.11
Core S	trategy and Development Control Policies (2008)	.11
North (Chelmsford Area Action Plan (2011)	12
Core S	trategy and Development Control Policies – Focused Review (2013)	13
	sford Draft Local Plan – Pre-Submission Document (2018) and Schedule of Proposed Main	
	ations (2019)	
	ce Base	
	field Conservation Area Character Appraisal (2009)	
	field Neighbourhood Plan Landscape Appraisal – Final Report (2019)	
	supporting evidence	
5.	Site Assessment	
	ed sites	
	2018 sites	
	field Parish Council Call for Sites	
Site as	sessment results	
6.	Conclusions	
	teps	
Viability	y	26
Appe	ndix A Site Assessment Summary Tables	28
Appe	ndix B Detailed Site Assessments (Neighbourhood Plan Call for	
)	36
,		
Figu	res	
	2.1: Broomfield Neighbourhood Plan Area. Source: Chelmsford City Council, 2016	
	4.1: Broomfield Policies Map. Source: Chelmsford Pre-Submission Local Plan, 2018	
	5.1: SLAA sites in Broomfield. Source: Chelmsford SLAA Annual Report, 2018	
	5.2: Broomfield NP Call for Sites submissions	
Table		
Table	2 5	
Tahle 1	· Summary of site assessment conclusions	23

Abbreviations used in the report

Abbreviation

BPC	Broomfield Parish Council
CCC	Chelmsford City Council
CSDCP	Core Strategy and Development Control Policies
На	Hectare
NCAAP	North Chelmsford Area Action Plan
NP	Neighbourhood Plan
NPPF	National Planning Policy Framework
QB	Qualifying Body
SLAA	Strategic Land Availability Assessment
TPO	Tree Preservation Order

1. Executive Summary

The Broomfield Neighbourhood Plan, which will cover the whole of Broomfield Parish, is being prepared in the context of the adopted Chelmsford Core Strategy and the emerging Chelmsford Local Plan. Broomfield Parish Council seeks to identify sites which are potentially suitable for allocation in the Neighbourhood Plan in order to guide development in the parish towards locations which will preserve and enhance the setting of the village of Broomfield. The assessment of sites is informed by a Landscape Appraisal prepared for the Neighbourhood Plan which identifies the areas of the parish with the most capacity for development, and by the potential contribution of development towards infrastructure identified as important through the Neighbourhood Plan consultation process, including active travel provision and community facilities.

Broomfield is classified as a Key Defined Settlement in the adopted Core Strategy, and as a Key Service Settlement in the emerging Local Plan. The spatial strategy in the emerging plan is designed for direct growth to the higher order settlements, including the Key Service Settlements outside the Green Belt, whilst respecting existing settlement patterns and avoiding sprawl and coalescence. Broomfield is expected to deliver approximately 200 homes over the period of the emerging Local Plan through its share of a strategic allocation north of Broomfield Hospital. Beyond this allocation, no specific housing requirement has been set for the parish and it is not imperative that the Neighbourhood Plan allocates sites for development in order to meet a housing target.

Although Broomfield is relatively free of environmental constraints, it sits on the western edge of the Chelmer Valley within a landscape which is quite sensitive to new development since it is visible from across the valley and the northern edge of Chelmsford. The valley acts as a buffer between the village of Broomfield and new development to the north-east of Chelmsford at Beaulieu Park, and it is designated as a 'Green Wedge' in the emerging Local Plan to safeguard its role in limiting coalescence and in providing opportunities for recreation and biodiversity. Opportunities for the westwards expansion of the village are limited by the sensitivity to change of the open farmland which rises steadily upwards from the edge of the settlement towards the Pleshey Farmland Plateau.

This site assessment considers 30 potential development sites, taking into account policies in both the adopted Core Strategy and emerging Local Plan as well as national planning criteria to establish which, if any, of the sites are suitable for development. These sites include those which were promoted through the Local Plan process and new sites which have been promoted through the Neighbourhood Plan Call for Sites. As there is no housing requirement for the neighbourhood area beyond that to be delivered through the strategic Local Plan allocation, the need for additional development will need to be justified through the Neighbourhood Plan and should be discussed with the Local Planning Authority to ensure the proposals will be supported.

The conclusions of the site assessment are that one site is suitable for allocation and that a further 12 sites are potentially suitable for allocation either in their entirety or in part, subject to constraints being addressed and to due consideration of Local Plan policy. One site is considered potentially suitable for allocation for business and commercial use, subject to the requirements of policies in the Local Plan. Nine sites are considered unsuitable for allocation, although two of these sites may be suitable for designation as Local Green Space in the Neighbourhood Plan. The remaining seven sites form part of larger sites or share similar boundaries, and therefore separate conclusions have not been presented for these sites.

This assessment is the first step in the consideration of site allocations. From the shortlist of potentially suitable sites identified in this report, the Parish Council should engage with Chelmsford City Council (CCC) and the community to select sites for allocation in the Neighbourhood Plan which best meet the objectives of the Neighbourhood Plan and the housing need for the plan area.

2. Introduction

Background

- 2.1 AECOM has been commissioned to undertake an independent site appraisal for the Broomfield Neighbourhood Plan (NP) on behalf of Broomfield Parish Council (BPC). The work undertaken was agreed with the Parish Council and the Ministry of Housing, Communities and Local Government in September 2019 as part of the national Neighbourhood Planning Technical Support Programme led by Locality.
- 2.2 It is important that the site assessment process is carried out in a transparent, fair, robust and defensible way and that the same process is applied to each potential site. Equally important is the way in which the work is recorded and communicated to interested parties.
- 2.3 The neighbourhood plan, which will cover the whole parish of Broomfield (see **Figure 2.1**), is being prepared in the context of the Chelmsford Local Development Framework and the Chelmsford Draft Local Plan. Neighbourhood plans are required to have regard to the strategic policies of adopted Local Plans and have regard to emerging Local Plans.
- 2.4 Neighbourhood Plans can add value to the Local Plan policies for the neighbourhood area by including policies and proposals to address local place-based issues. The intention, therefore, is for the Local Plans to provide a clear overall strategic direction for development whilst finer detail can be determined through the neighbourhood planning process where appropriate.

Shower is the second of the se

Figure 2.1: Broomfield Neighbourhood Plan Area. Source: Chelmsford City Council, 2016.

- 2.5 The Core Strategy and Development Control Policies (CSDCP) document was adopted by Chelmsford Borough Council in February 2008. It provides policies to manage the borough's strategic growth from 2001 to 2021, alongside policies for determining planning applications. The CSDCP states that 14,000 new homes will be provided in Chelmsford over the plan period and sets a housing requirement for settlements across the borough based on the settlement hierarchy. Broomfield is identified as a 'Key Defined Settlement' in the hierarchy and is expected to contribute towards an overall requirement of 4,239 dwellings to be delivered in the Chelmsford urban area, South Woodham Ferrers and the Key Defined Settlements.
- 2.6 The CSDCP also states that new neighbourhoods north of Chelmsford will provide a further 4,000 dwellings. The North Chelmsford Area Action Plan (NCAAP), adopted in July 2011, allocates sites and contains policies to guide the development of these new neighbourhoods. The NCAAP sets a limit of up to 800 new homes to be delivered in North West Chelmsford, distributed across four site allocations which are wholly or partly in Broomfield Parish, and a further 3,200 homes in North East Chelmsford, distributed across 22 allocated sites, four of which are either wholly or partly within Broomfield Parish.
- 2.7 CCC is also preparing a new Local Plan, which was submitted for examination in June 2018. Broomfield is defined as a 'Key Service Settlement' where strategic growth will be focused, and an area adjacent to Broomfield Hospital is identified as a 'Strategic Growth Site'. The site is expected to deliver approximately 450 new homes and a neighbourhood centre. Around 45% of the site is within Broomfield Parish, with the remainder in Little Waltham Parish.
- 2.8 Beyond the North of Broomfield allocation, no additional growth targets have been set for Broomfield in the draft plan, and it is therefore not imperative that the NP allocates land for housing or other uses. However, BPC intend to identify sites which may be able to deliver additional housing which meets local needs, as well as possible community uses, and may consider allocating such sites in the NP, particularly where development has the potential to contribute to and enhance local infrastructure provision.
- 2.9 The purpose of AECOM's site appraisal is to produce a clear assessment as to whether the identified sites are appropriate for allocation in the NP, in particular whether they comply with both the National Planning Policy Framework and the strategic policies of the adopted Development Plan; and from this group of sites, identify which are the best sites to meet the objectives of the NP. The report is intended to help the group to ensure that the Basic Conditions considered by the Independent Examiner are met, as well as any potential legal challenges by developers and other interested parties.

3. Methodology

3.1 The approach to the site assessment is based on the Government's Planning Practice Guidance. The relevant sections are Housing and Economic Land Availability Assessment (March 2015)¹, Neighbourhood Planning (updated February 2018)² and Locality's Neighbourhood Planning Site Assessment Toolkit³. These all encompass an approach to assessing whether a site is appropriate for allocation in a Neighbourhood Plan based on whether it is suitable, available and achievable. In this context, the methodology for identifying sites and carrying out the site appraisal is presented below

Task 1: Identify Sites to be included in the Assessment

- 3.2 The first task is to identify which sites should be considered as part of the assessment.
- 3.3 For the Broomfield NP, this included sites identified in the Broomfield Neighbourhood Plan Call for Sites consultation undertaken by Broomfield Parish Council between October and November 2019.
- 3.4 The most recent update of the Strategic Land Availability Assessment (SLAA) for Chelmsford City Council was reviewed to identify sites within the neighbourhood area.
- 3.5 Sites identified through the Call for Sites consultation which had not already been assessed through the SLAA were appraised using AECOM's site assessment pro-forma.

Task 2: Gathering Information for Site Assessments

- A site appraisal pro-forma has been developed by AECOM to assess potential sites for allocation in the Neighbourhood Plan. It has been developed based on the Government's National Planning Practice Guidance, the Site Assessment for Neighbourhood Plans: A Toolkit for Neighbourhood Planners (Locality, 2015)⁴ and the knowledge and experience gained through previous Neighbourhood Planning site assessments. The purpose of the pro-forma is to enable a consistent evaluation of each site against an objective set of criteria.
- 3.7 The pro-forma utilised for the assessment enabled a range of information to be recorded, including the following:
 - General information:
 - Site location and use; and
 - Site context and planning history.
 - Context:
 - Type of site (greenfield, brownfield etc.); and
 - Suitability:
 - Site characteristics;
 - Environmental considerations;
 - Heritage considerations;
 - Community facilities and services; and
 - Other key considerations (e.g. flood risk, agricultural land, tree preservation orders).

¹ Available at https://www.gov.uk/guidance/housing-and-economic-land-availability-assessment

² Available at https://www.gov.uk/guidance/neighbourhood-planning--2

³ Available at https://neighbourhoodplanning.org/toolkits-and-guidance/assess-allocate-sites-development/

⁴ https://neighbourhoodplanning.org/toolkits-and-guidance/assess-allocate-sites-development/

Availability

Task 3: Site Assessment

3.8 The next task was to complete the site pro-formas. This was done through a combination of desk top assessment and site visits. The desk top assessment involved a review of the conclusions of the existing evidence and using other sources including Google Maps/Streetview and MAGIC maps in order to judge whether a site is suitable for the use proposed. The site visits allowed the team to consider aspects of the site assessment that could only be done visually. It was also an opportunity to gain a better understanding of the context and nature of the neighbourhood area.

Task 4: Consolidation of Results

- 3.9 Following a site visit, the desktop assessments were revisited to finalise the assessments and compare the sites to judge which were the most suitable to meet the housing requirement.
- 3.10 A 'traffic light' rating of all sites has been given based on whether the site is an appropriate candidate to be considered for allocation in the Neighbourhood Plan. The traffic light rating indicates 'green' for sites that show no constraints and are appropriate as site allocations, 'amber' for sites which are potentially suitable if issues can be resolved and 'red' for sites which are not currently suitable. The judgement on each site is based on the three 'tests' of whether a site is appropriate for allocation i.e. the site is suitable, available and achievable.

Task 5: Indicative Housing Capacity

- 3.11 If landowners/developers have put forward a housing figure, this has been used if appropriate. If a site has been granted planning permission but the site has not yet been started or completed, then this capacity figure has been used.
- 3.12 Where there are no estimated figures provided, the density assumption of 30 dph is used in accordance with Policy DC3 of the CSDCP (2008) and the recent Housing Implementation Strategy (November 2018)⁵, submitted as evidence to the Local Plan examination.

⁵ Available at https://www.chelmsford.gov.uk/planning-and-building-control/planning-policy-and-new-local-plan/new-local-plan/evidence-base/

4. Policy Context

- 4.1 The Neighbourhood Plan policies and allocations must be in general conformity with the strategic policies of the adopted development plan, and it is recommended that consideration is given to the direction of travel of the emerging development plan so that policies are not superseded by a newly adopted Local Plan.
- 4.2 A number of sources have been reviewed in order to understand the context for potential site allocations. This includes national policies, local policies (adopted and emerging Local Plan policies) and relevant evidence base documents.
- 4.3 National policy is set out in the National Planning Policy Framework (2019)⁶ and is supported by Planning Practice Guidance⁷ (PPG). The NPPF is a high-level document which sets the overall framework for the more detailed policies contained in local and neighbourhood plans.
- 4.4 The key documents making up the adopted statutory development plan (Chelmsford Local Development Framework 2001-21) for Broomfield are:
 - Core Strategy and Development Control Policies (2008)8;
 - North Chelmsford Area Action Plan (2011)9; and
 - Focused Review Core Strategy and Development Control Policies (2013)¹⁰.
- 4.5 Chelmsford City Council (CCC) is in the process of preparing a single Local Plan covering the whole of the City Council's area. When adopted, this will replace all of the existing development plan documents listed above and will cover the period to 2036. The new local Plan is currently subject to Examination in Public by a Planning Inspector appointed by the Secretary of State. Adoption is anticipated in late 2019 or early 2020. The most recent iteration of the new Local Plan is listed below:
 - Chelmsford Pre-Submission Local Plan and Policies Map (2018)¹¹
- 4.6 Following the end of the examination hearings, CCC consulted on proposed modifications to the Local Plan between August and September 2019. These modifications are required to allow the plan to be found sound by the Planning Inspector, and the pre-submission Local Plan should be read in conjunction with the following proposed modifications:
 - Schedule of Proposed Main Modifications (2019)¹².
- 4.7 The village of Broomfield contains a Conservation Area which covers the historic village centre. Chelmsford Borough Council prepared a Conservation Area Character Appraisal ¹³ in 2009 which identifies heritage assets and provides guidance to shape future development in and around the Conservation Area.
- 4.8 To aid the preparation of the NP, BPC commissioned a Landscape Appraisal to identify landscape characteristics and sensitivities across the parish. The final report¹⁴, published in February 2019, assesses the capacity of eight discrete areas to accommodate new development and provides guidance on measures to mitigate the impact of development.
- 4.9 The relevant policies and findings of the above documents are highlighted below.

⁶ Available at <u>www.gov.uk/guidance/national-planning-policy-framework</u>

⁷ Available at <u>www.gov.uk/government/collections/planning-practice-guidance</u>

⁸ Available at www.chelmsford.gov.uk/planning-and-building-control/planning-policy-and-new-local-plan/existing-local-plans/

⁹ Available at <u>www.chelmsford.gov.uk/planning-and-building-control/planning-policy-and-new-local-plan/existing-local-plans/</u>

¹⁰ Available at www.chelmsford.gov.uk/planning-and-building-control/planning-policy-and-new-local-plan/existing-local-plans/

¹¹ Available at https://www.chelmsford.gov.uk/planning-and-building-control/planning-policy-and-new-local-plan/new-local-plan/local-plan-examination-documents/

¹² Available at www.chelmsford.gov.uk/planning-and-building-control/planning-policy-and-new-local-plan/new-local-plan/local-plan-examination/local-plan-examination-documents/

¹³ Available at www.chelmsford.gov.uk/planning-and-building-control/conservation-areas-and-listed-buildings/conservation-areas-in-chelmsford/

¹⁴ Available at <u>www.essexinfo.net/broomfield-neighbourhood-plan-2/landscape-appraisal/</u>

Planning Policy

National Planning Policy Framework (2019)

- 4.10 The policies of relevance to development in Broomfield are set out below, but this report has regard to all other aspects of national planning policy where appropriate.
- 4.11 **Paragraph** 77 sets out that, in rural areas, planning policies and decisions should be responsive to local circumstances and support housing developments that reflect local needs.
- 4.12 **Paragraph 78** adds that, to promote sustainable development in rural areas, housing should be located where it will enhance or maintain the vitality of rural communities. Planning policies should identify opportunities for villages to grow and thrive, especially where this will support local services.
- 4.13 **Paragraph 79** states that planning policies and decisions should avoid the development of isolated homes in the countryside unless one or more of the following circumstances apply:
 - There is an essential need for a rural worker, including those taking majority control of a farm business, to live permanently at or near their place of work in the countryside;
 - The development would represent the optimal viable use of a heritage asset or would be appropriate enabling development to secure the future of heritage assets;
 - The development would re-use redundant or disused buildings and enhance its immediate setting;
 - The development would involve the subdivision of an existing residential dwelling; or
 - The design is of exceptional quality, in that it:
 - Is truly outstanding or innovative, reflecting the highest standards in architecture, and would help to raise standards of design more generally in rural areas; and
 - Would significant enhance its immediate setting and be sensitive to the defining characteristics of the local area.
- 4.14 **Paragraph 171** states that plans should allocate land with the least environmental or amenity value, where consistent with other policies in the NPPF. Footnote 53 suggests that where significant development of agricultural land is demonstrated to be necessary, areas of poorer quality land should be preferred to those of a high quality.

Core Strategy and Development Control Policies (2008)

- 4.15 The policies of relevance to development in Broomfield include:
- 4.16 **Policy CP7 Area Action Plans** sets out the council's intention to prepare and implement the North Chelmsford Area Action Plan (NCAAP), which will allocate land for 'greenfield' development to the north-east of Springfield, and to the west/north-west of the Broomfield area.
- 4.17 **Policy CP9 Protecting Areas of Natural and Built Heritage and Archaeological Importance** sets out a commitment to the protection and enhancement of the natural and historic environment, including through designation of Conservation Areas and Green Wedges.
- 4.18 **Policy CP15 Meeting the Housing Needs of our Communities** sets out the requirement for a mix of dwelling types and sizes, and the criteria in which rural 'exception' sites may be allocated (in conjunction with Policies DC31 and DC32).
- 4.19 **Policy CP22 Securing Economic Growth** emphasises the role of the NCAAP in allocating sites to attract economic investment and secure job growth.
- 4.20 **Policy DC3 Managing Development Density in Different Locations** sets out expectations on density which indicate that development within Broomfield's Defined Settlement boundary would normally be between 30 and 60 dwellings per hectare, depending on site context.
- 4.21 **Policy DC3 Managing Development Density in Different Locations** sets out that planning permission for development in the Green Wedge will only be granted for:

- development directly associated with agriculture, forestry, leisure and recreational uses or nature conservation; or
- essential facilities for outdoor sport or recreation, nature conservation areas, cemeteries and for other uses of land which preserve the open character of the Green Wedge, and which do not conflict with the purposes of the Green Wedge designation; or
- the limited alteration, extension, or replacement of existing dwellings; or limited alteration or extension of existing institutional or community uses, such as schools; or
- Park and Ride facilities or other essential infrastructure, if no suitable site outside a Green Wedge or the Metropolitan Green Belt is available.

North Chelmsford Area Action Plan (2011)

- 4.22 The North Chelmsford Area Action Plan (NCAAP) sets out how CCC will manage development growth in North Chelmsford up to 2021, and then beyond. It implements in detail the Spatial Strategy contained within the Core Strategy and Development Control Policies document, by setting out a series of themes and objectives which reflect the Strategic Objectives in the Core Strategy, as well as allocating sites for development.
- 4.23 The following objectives and site allocations are of particular relevance to Broomfield.
- 4.24 **Objective MG2 Managing and Limiting Growth** seeks to provide education, health and community infrastructure to support new neighbourhoods and address the existing deficiencies in the Broomfield area.
- 4.25 **Objective MG3 Containing Urban Growth** seeks to ensure that new development at North West Chelmsford is planned in relation to specific local opportunities, constraints and requirements, and establish Defined Settlement boundaries for Broomfield to contain development.
- 4.26 **Objective EPE1 Protecting Natural and Built Resources d**efines the Chelmer Valley Green Wedge, ancient monuments, conservation areas, registered parks and gardens, and protect, enhance and create biodiversity networks.
- 4.27 **Objective ECP1 Maintaining Economic Competitiveness** seeks to enable the continued prosperity of key businesses and employers in the Plan area, in particular Broomfield Hospital.
- 4.28 **Site Allocation 1 Land north of Hospital Approach and south of Woodhouse Lane** allocates land directly east of Broomfield Hospital for 150-200 new homes and a local centre providing up to 3000 sq. m. gross floorspace for employment and retail use, and accommodation for a two GP doctors' surgery (requirement subsequently varied).
- 4.29 **Site Allocation 2 Land to south and west of Broomfield Place and Broomfield Primary School** allocates land to the south of the village centre for 150-200 new homes, a two-form entry primary school with early years and childcare provision, and non-residential community uses. Development on this site has not commenced, and the allocation has been withdrawn from the draft Local Plan.
- 4.30 **Site Allocation 4 Land north of Copperfield Road** allocates land adjacent to existing development in the northwest of Chelmsford for 220-270 new homes, primarily in the form of houses with gardens.
- 4.31 **Site Allocation 5 Land west of the green way** allocates a large area of land north of the A130 and east of Essex Regiment Way for housing-led development. The majority of the allocation is in Springfield Parish, but the northern part falls within Broomfield. Development will be predominantly houses, and densities range from 30-50 dwellings per hectare. The highest densities will be concentrated in 2-3 storey blocks of flats along a new spine boulevard. The allocation is also expected to deliver new schools, recreational facilities, employment floorspace and a Gypsy and Traveller site.
- 4.32 Site Allocation 6 Land north and south of Belsteads Farm Lane and Channels Golf Course allocates golf course land for residential development. The majority of the allocation is

- in Little Waltham Parish, but the southern part (south of Falcon Bowling Club) falls within Broomfield. Development will be predominantly houses, at densities of between 30-40 dwellings per hectare. The allocation is also expected to deliver leisure uses, places of worship and conference facilities.
- 4.33 **Broomfield Hospital Special Policy Area** enables the operational and functional requirements of Broomfield Hospital to be planned in a strategic and phased manner as it is outside the defined settlement of Broomfield where ordinarily policy would constrain new development. Development at the hospital will be considered in the context of the masterplan approved in 2003.

Core Strategy and Development Control Policies – Focused Review (2013)

- 4.34 The Focused Review updated several of the policies in the 2008 Core Strategy. The revised policies of relevance to development in Broomfield include:
- 4.35 **Policy CP1 Securing Sustainable Development** promotes and secure sustainable development. This means linking housing and employment needs and directing development to locations supported by effective transport provision.
- 4.36 **Policy CP5 Containing Urban Growth** sets out that growth will be contained by defining the physical limit of the Urban Areas of Chelmsford and the Defined Settlements. The character and beauty of rural areas beyond the Green Belt will be protected, while rural economies and economies will be supported.
- 4.37 **Policy CP15 Meeting the Housing Needs of our Communities** sets out the requirement for development to provide a mix of dwelling types and sizes, as well as affordable housing requirements (in conjunction with Policies DC31 and DC32).
- 4.38 **Policy DC2 Managing Development in the Countryside Beyond the Metropolitan Green Belt** sets out that the countryside within the Rural Area beyond the Metropolitan Green Belt will be protected for its intrinsic character and beauty.
- 4.39 **Policy DC12 Infilling in the Countryside** sets out the criteria under which planning permission will be granted for residential infilling outside the Urban Areas or Defined Settlement boundaries.
- 4.40 **Policy DC31 The provision of Affordable Housing** sets a 35% target for affordable housing on all development sites which:
 - have a capacity of 15 or more dwellings; or
 - comprise an area of 0.5ha or larger; or
 - lie within a small rural Defined Settlement and have a capacity for 5 or more dwellings.
- 4.41 **Policy DC32 Rural Housing Need** sets out the criteria under which permission may be granted for affordable housing on small sites within or adjoining small rural Defined Settlements in order to meet local rural housing need. The policy states that some market housing may be acceptable to cross-subsidise affordable homes.

Chelmsford Draft Local Plan – Pre-Submission Document (2018) and Schedule of Proposed Main Modifications (2019)

- 4.42 The draft Local Plan was submitted for examination in January 2018, and as part of the examination a schedule of proposed modifications was subject to consultation in summer 2019. The policies of relevance to development in Broomfield (including proposed modifications where applicable) include:
- 4.43 **Strategic Policy S1 Spatial Principles** seeks to locate development at well-connected and sustainable locations, focusing growth at the higher order settlements, and respecting the

- existing development pattern and hierarchy of other settlements. It aims to respect the character and appearance of landscapes and the built environment, and to preserve or enhance the historic environment and biodiversity.
- 4.44 **Strategic Policy S2 Securing Sustainable Development** sets out that the Council will take a positive approach when considering development proposals that reflects the presumption in favour of sustainable development contained in the National Planning Policy Framework.
- 4.45 **Strategic Policy S5 Conserving and Enhancing the Historic Environment** sets out that the Council will designate Conservation Areas and keep them under review, and will place great weight on the preservation and enhancement of designated heritage assets and their setting. In addition, it will seek to conserve and where appropriate enhance the significance of non-designated heritage assets.
- 4.46 **Strategic Policy S6 Conserving and Enhancing the Natural Environment** sets out the Council's commitment to the conservation and enhancement of the natural environment through the protection of designated sites and species, whilst planning positively for biodiversity networks and minimising pollution.
- 4.47 **Strategic Policy S8 Housing and Employment Requirements** sets out the housing requirement of a minimum of 18,515 net new homes over the plan period to 2036. It also allocates 9 new permanent Gypsy and Traveller pitches over the same period, and provides for 24 new permanent Travelling Showpeople plots.
- 4.48 **Strategic Policy S9 The Spatial Strategy** identifies Broomfield in the Settlement Hierarchy as a 'Key Service Settlement' outside the Green Belt. It is within Growth Area 2 ('North Chelmsford'), with a strategic allocations for 450 homes at 'Site 6 North of Broomfield', which is partly within Broomfield and partly within Little Waltham. The remainder of the parish does not have a specific housing allocation.
- 4.49 **Strategic Growth Site 6 North of Broomfield** allocates land to the north of Woodhouse Lane and west of Blasford Hill (marked as '6' on the Local Plan policies map at **Figure 4.1**) for around 450 homes, a neighbourhood centre and a standalone early years and childcare nursery. Approximately half of the allocation is in Broomfield, with the remainder in Little Waltham. The policy sets masterplanning principles which are expected to guide development across the whole site.
- 4.50 **Policy SPA1 Broomfield Hospital Special Policy Area** sets out policies to support health related proposals which support the role, function and operation of Broomfield Hospital. This includes optimising access by public transport; strengthening the network of pedestrian routes and spaces; and limiting the scale and mass of buildings at the edge of the estate. New development proposals at Strategic Growth Site 6 North of Broomfield, to the north of the Hospital, will incorporate a new access road from Main Road (B1008), providing the opportunity for the Hospital to extend this road across land to be safeguarded within the Hospital campus, ensuring successful integration with the existing internal road network of the Hospital. The Special Policy Area is marked as 'SPA' on the map at **Figure 4.1**.

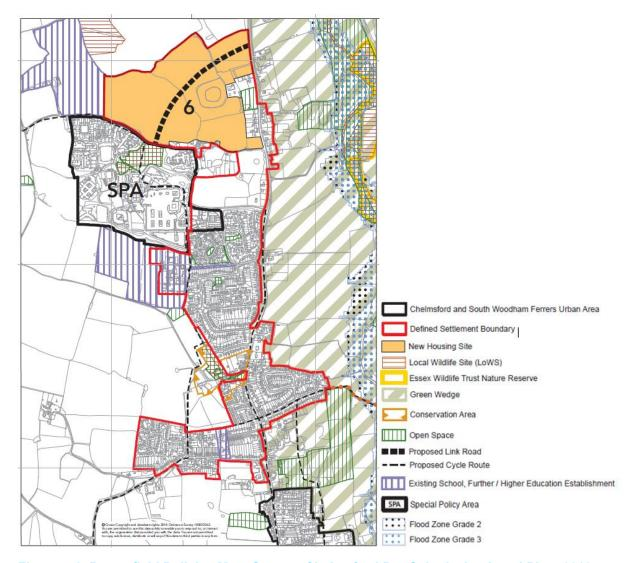


Figure 4.1: Broomfield Policies Map. Source: Chelmsford Pre-Submission Local Plan, 2018.

Policy CO3 – New Buildings and Structures in the Green Wedge sets out the scale and type of development which is acceptable within the Green Wedge, a local landscape designation that recognises the crucial role of the main river valleys in providing important open green networks for wildlife, flood storage capacity, leisure and recreation and sustainable means of transport. The Green Wedge also has an important role in preventing settlement coalescence and maintaining a sense of place and identity for neighbourhoods.

The policy states that permission will be granted for new buildings and structures where development does not conflict with the purposes of the Green Wedge designation, and is for:

- a local community facility where there is a demonstrated need; or
- a local community facility that supports the role and function of the Green Wedge; or
- agriculture and forestry or where it supports the sustainable growth and expansion of an existing, authorised and viable business where it can be demonstrated that there is a justified need; or
- local transport infrastructure and other essential infrastructure or development which supports existing or potential utility infrastructure where the Green Wedge or location is appropriate and the benefits of which override the impact on the designation; or
- appropriate facilities for outdoor sport, outdoor recreation and cemeteries; or
- a rural worker's dwelling in accordance with Policy CO8; or
- infilling in accordance with Policy CO5; or
- limited affordable housing for local needs in accordance with Policy HO2; or
- extensions or alterations to buildings in accordance with Policy CO7; or

- redevelopment of previously developed land in accordance with Section B of this Policy; or
- replacement buildings in accordance with Section C of this Policy; or
- residential outbuildings in accordance with Section D of this Policy.

The policy is supplemented by Sections B to D which set out the criteria under which permission will be granted for the redevelopment of previously developed land and the construction of replacement dwellings and outbuildings.

4.51 **Policy CO5 – Infilling in the Green Belt, Green Wedge, and Rural Area** sets out that planning permission will be granted for infilling in the Green Wedge provided that the site is a small gap in an otherwise built-up frontage; and the development does not detract from the existing character or appearance of the area, and would not unacceptably impact on the function and objectives of the designation.

Evidence Base

Broomfield Conservation Area Character Appraisal (2009)

- 4.52 The Conservation Area Character Appraisal report identifies the character and qualities of the Broomfield Conservation Area (see **Figure 4.2**) and puts forward proposals for its management and enhancement. It sets out the key designated and non-designated heritage assets in the village's historic core, as well as important views, tree groups and focal buildings, and is a material consideration in the determination of planning applications.
- 4.53 The Character Appraisal states that the village appears to have developed as a small agricultural and commercial settlement along a key north-south route linking Chelmsford with Braintree and Long Melford (now the B1008 Main Road). It highlights the open character of Church Green and the surrounding buildings and its separation from the more modern development to the south and east of the Conservation Area. St Mary's Church, The Hall and the King's Arms Public House are identified as key landmarks.
- 4.54 The Conservation Area contains eight individual listed buildings (mainly residential/domestic), the most significant being the Grade II* listed St. Mary's Church, the tower of which is a scheduled monument. A further residential building is locally listed, as is the war memorial on Church Green. With the exception of a collection of late 20th century buildings south of Church Green, all of the buildings within the Conservation Area are judged to make a positive contribution to its character.
- 4.55 The Character Appraisal sets out opportunities to enhance the Conservation Area, which are primarily minor recommendations aimed at ensuring boundary treatments, architectural detailing, street furniture and surfacing contribute to an overall sense of coherence across the historic centre of the village. While it does not provide guidance for future development within the Conservation Area, it identifies important views from outside the Conservation Area towards St Mary's Church and The Hall, including across open fields to the northwest and southwest. These views would have the effect of limiting the potential for development along the western and southern edges of the Conservation Area where it protrudes from the existing built-up area.

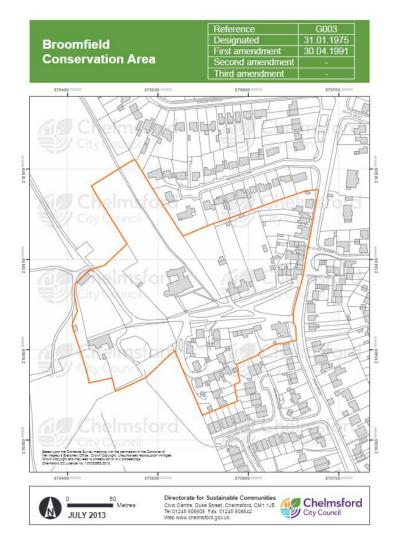


Figure 4.2: Broomfield Conservation Area. Source: Chelmsford City Council, 2013.

Broomfield Neighbourhood Plan Landscape Appraisal – Final Report (2019)

- 4.56 The Broomfield NP Landscape Appraisal report was prepared to provide robust evidence for policies in the emerging Neighbourhood Plan and to inform judgements on the sensitivity and capacity of land to accommodate housing and employment development. A total of eight areas were assessed for the report, covering the entire parish (and in some cases extending beyond the boundary) apart from the principal built-up areas of Broomfield and north Chelmsford. These areas are listed below and illustrated on the map in **Figure 4.3**:
 - Area A: Chelmer Valley at Butler's Farm
 - Area B: Chelmer Valley at Mill Lane
 - Area C: Chelmer Valley at Roselawn and Campion Farms
 - Area D: Northwest Chelmsford Between Patching Hall Lane and Hollow Lane
 - Area E: Broomfield Place to Broom Wood
 - Area F: West of Broomfield
 - Area G: West Broomfield Plateau Farmland
 - Area H: North Broomfield
- 4.57 Of these areas, C, D, E and H are identified as having the potential to accommodate limited residential development, whilst A, B, F and G are considered to be especially sensitive and should be retained as open countryside and landscape which forms a setting for Broomfield. No areas are identified as suitable for commercial development. The report recommends that future growth in Broomfield should be directed towards a number of small to modest

developments which are sensitively designed to conserve the character of the existing settlement and to contribute to the conservation and enhancement of Broomfield's setting. It sets out a series of guidelines intended to guide future development and inform the management of the landscape around the existing settlement.

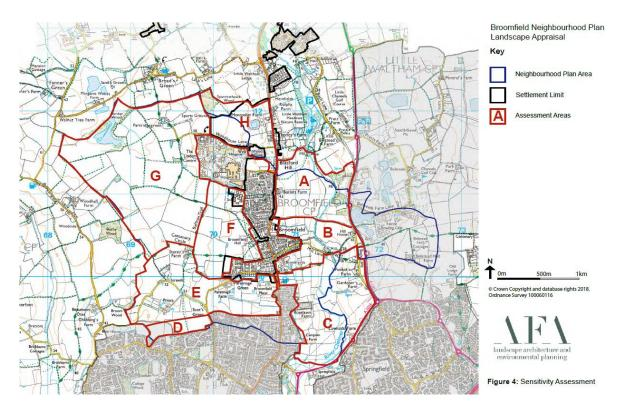


Figure 4.3: Broomfield Neighbourhood Plan Assessment Areas. Source: Broomfield Neighbourhood Plan Landscape Appraisal (2019)

Other supporting evidence

- 4.58 The development of the Neighbourhood Plan objectives has also been informed by the Broomfield Village Design Statement (2011) and Community Landscape Character Statement (2010), which set out considerations regarding the preservation and enhancement of landscapes and the built environment within the parish.
- 4.59 The Landscape Character Statement highlights distinct landscape areas, sets out priorities for preserving these areas, and highlights possible opportunities for improvement. Many of its recommendations are taken forward in the Landscape Appraisal report (2019).
- 4.60 The Village Design Statement has been adopted as Supplementary Planning Guidance by CCC and is used in the determination of planning applications in Broomfield. It sets out priorities for transport improvements, including possible new cycle routes, and guidance on design, including on the scale of new development and its relationship with the existing built-up area and the wider landscape. It is recommended that any site allocations policies in the Neighbourhood Plan reflect the objectives of the design statement, and opportunities for development to contribute to sustainable/active travel networks are explored during detailed discussions with landowners.

5. Site Assessment

Identified sites

- 5.1 The sites to be considered through this site appraisal have been identified through:
 - CCC's SLAA report (2018); and
 - BPC's Call for Sites (2019).

SLAA 2018 sites

- 5.2 The CCC SLAA (July 2018) considered 27 sites in the Broomfield NP area, which were identified through four 'Calls for Sites' in 2014, 2015, 2017 and 2018. A number of these sites cover a large area, and there is considerable overlap between some of the sites. Each site assessed through the SLAA was given individual scores from 1-3 for suitability, availability and achievability.
- 5.3 The SLAA identifies 40 separate parcels within the NP area, illustrated in **Figure 5.1**. These parcels are made up of single SLAA sites, parts of sites, or combinations of several sites, but individual assessments of the parcels have not been published by CCC. It is therefore not possible to ascertain the council's conclusions on each of the 40 parcels, and this report looks instead at the 27 sites identified through CCC's Calls for Sites.

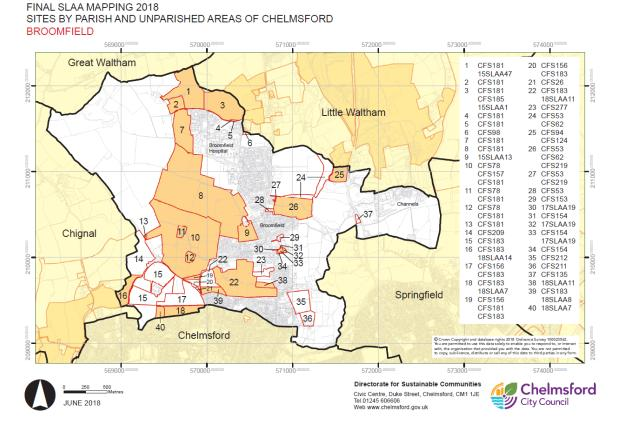


Figure 5.1: SLAA sites in Broomfield. Source: Chelmsford SLAA Annual Report, 2018.

5.4 Eight of the SLAA sites were discounted by CCC since they fall in the 'Green Wedge' identified on the draft Local Plan policies map. At the time the SLAA was conducted, policies related to development within the Green Wedge were restrictive, with most forms of development being precluded. Main Modifications proposed during the Local Plan examination have altered the wording of these policies, providing more flexibility on the type of development and on the

- consideration of proposals for development in the Green Wedge. This report therefore reconsiders the discounted sites in light of the changes made to the draft Local Plan as it proceeds through the examination.
- 5.5 Site CFS94 is composed of a southern and a northern parcel. The larger northern parcel is entirely within Little Waltham Parish. The southern parcel crosses the Broomfield/Little Waltham parish boundary and corresponds exactly to the boundary of CFS124. For the purposes of this report, only the conclusions relating to CFS124 have been reviewed.
- 5.6 Sites CFS153, CFS154 and 17SLAA19 form part of a larger site which was promoted through the Neighbourhood Plan Call for Sites (BNP1). Although the SLAA conclusions for each site are presented in this report, it is considered that the new site boundary supersedes the individual sites submitted to CCC during the preparation of the Local Plan. Conclusions and recommendations are therefore provided within the assessment of BNP1.
- 5.7 Similarly, site CFS212 was submitted to CCC as part of the Local Plan Call for Sites, but has been promoted through the Neighbourhood Plan Call for Sites with a revised boundary to include previously developed land to the north (site BNP3). It is considered that the new site boundary supersedes that of CFS212, and conclusions and recommendation are presented within the assessment of site BNP3. A small part of this site (Roselawn Farm) is also included within site BNP4.
- 5.8 Two large sites to the west of the village of Broomfield (CFS181 and CFS183) are of a scale that is unsuitable for allocation in the Neighbourhood Plan and are composed of several separate parcels. Smaller parts of these sites were also promoted through CCC's Calls for Sites which are of a more appropriate size for potential allocation. Where applicable, conclusions and recommendations are presented within the assessment of the smaller sites.
- 5.9 Sites CFS185 and 15SLAA1 correspond with the boundary of Local Plan Strategic Site 6 'North of Broomfield'. As this is an allocation in the emerging Local Plan, this report does not revisit CCC's conclusions on either of these sites.

Broomfield Parish Council Call for Sites

5.10 Broomfield Parish Council issued a Call for Sites in October 2019 which resulted in seven sites being submitted for consideration for allocation in the NP. There is considerable overlap between several of these sites and those submitted to CCC for the SLAA. For the purposes of this report, where the site boundaries are very similar, the most recent submission has been used, and conclusions presented within the respective assessments of the sites submitted through the NP Call for Sites. The seven sites are shown on the map at **Figure 5.2**.



Figure 5.2: Broomfield NP Call for Sites submissions

Site assessment results

- 5.11 In total, 30 sites are considered in this report. For each site assessed through the SLAA, CCC's conclusions were reviewed to take into account changes made to the emerging Local Plan as it has progressed through the examination, and the conclusions of the Landscape Appraisal prepared for the Neighbourhood Plan. For the sites which have come forward through the NP Call for Sites a full assessment was carried out, based on a mixture of desktop research and the site visit, and presented in the proformas at Appendix B.
- 5.12 **Table 1** provides a summary of the findings of the assessment of all known potential development sites within the Broomfield Neighbourhood Plan area. The final column in the table is a 'traffic light' rating for each site, indicating whether the site is appropriate for allocation. **Red** indicates the site is not appropriate for allocation through the Neighbourhood Plan and **Green** indicates the site is appropriate for allocation. **Amber** indicates the site is less sustainable or may be appropriate for allocation through the Neighbourhood Plan if certain issues can be resolved or constraints mitigated. **Appendix A** contains the detailed assessment of each site along with recommendations on next steps.
- 5.13 The assessment has identified one site which is considered to be suitable for allocation in the NP (BNP5). This site has the potential to form an extension to the Chelmsford urban area by filling in a gap between new development to the east and a scheme which is currently under construction to the west, and it is not considered that development of the site would have an adverse impact on the open farmland to the north. However, it is partially constrained by its proximity to heritage assets, and this should be considered if the site were to be allocated.
- 5.14 A further 12 sites are considered to be potentially suitable for allocation, subject to constraints being mitigated or to the requirements of policies within the emerging Local Plan. Of these, two sites (CFS211 and BNP3) are considered potentially suitable for allocation in their entirety while the remaining ten sites (CFS53, CFS62, CFS78, CFS181, CFS183, CFS219, 18SLAA11, BNP1, BNP2 and BNP4) are considered suitable for partial allocation. An additional site (CFS135) is considered potentially suitable for allocation for business or commercial use.

- 5.15 Several of the potentially suitable sites are constrained by the Green Wedge designation in the emerging Local Plan, which restricts the type of development which is likely to be supported on land within the designated area. The policy also limits the extent to which sites in the Green Wedge can be developed, in order to prevent coalescence between settlements and to ensure that opportunities for recreation, biodiversity and wildlife movement are safeguarded. Any decision to allocate these sites for development should be taken in light of the policy restrictions, and it is recommended that engagement with landowners and the Local Planning Authority is undertaken to ensure that the proposed allocations would be supported.
- 5.16 As part of the NP Call for Sites, land promoters were asked to identify any potential community uses or active travel infrastructure provision which could be delivered alongside development proposals. The submissions for sites BNP3 and BNP4 indicate that residential development could enable the delivery of cycle routes connecting Broomfield with Little Waltham and with North East Chelmsford, and there is the potential for these routes to link up with the cycle route which is proposed to the west of Broomfield. Both submissions also include proposals for public open space to be created, including possible access to the southern Chelmer Valley, which could provide an additional community benefit. The submission for BNP1 indicates that Brooklands House is being considered for a change of use from residential to community use, enabled by residential development on other parts of the site. Should any of these sites be considered for allocation in the NP, it is recommended that the further details on these proposals are obtained from the landowners and that policies in the plan make support for development conditional on delivery of these facilities.
- 5.17 Nine sites are not considered to be suitable for allocation in the NP. One of these sites (CFS26) is considered to be unavailable since planning permission has recently been granted for redevelopment of the site, while CFS124 is considered unsuitable due to significant environmental constraints. The remaining sites (CFS156, CFS157, CFS209, 15SLAA13, 15SLAA47, 18SLAA08, 18SLAA14) are not considered suitable on the grounds that development would have adverse impacts on the landscape and would not be in accordance with emerging Local Plan policy CO4 or with the recommendations of the Landscape Appraisal.
- 5.18 The seven remaining sites either form part of larger sites considered in the assessment or share similar boundaries with other sites. In these cases, the overlaps have been noted in the individual site assessments and one set of conclusions drawn on their suitability for allocation in the Neighbourhood Plan.

Table 1: Summary of site assessment conclusions

Site Ref.	Location/ description	Site area (ha) ¹⁵	Current land use	Site Capacity ¹⁶	Assessment of suitability for allocation
CFS26	New Build at Paglesham House, Hollow Lane, Broomfield	0.15	Residential	4	Unsuitable for allocation
CFS53	Land east of Main Road, Broomfield	15.4	Agricultural land, some residential development	247	Partly suitable for allocation
CFS62	Land north of Cricketers Close, Broomfield	14.9	Agricultural land, not previously developed	221	Partly suitable for allocation
CFS78	Staceys, School Lane, Broomfield	48.6	Agricultural land, farm and outbuildings	1020	Partly suitable for allocation
CFS124	Land Opposite Mid Essex Gravel Pits Ltd, Essex Regiment Way, Little Waltham	7.58 (3.32 in Broomfield)	Woodland	0	Unsuitable for residential allocation Potentially suitable for Local Green Space designation
CFS135	Land north of the Old Coal Yard, Little Waltham	0.38	Greenfield, possibly previously developed	0	Potentially suitable for business/commercial allocation
CFS153	206 and 208 Main Road, Broomfield	0.43	Residential and outbuildings	0	See BNP1 assessment
CFS156	Land South West of 2 Scotts Green, Hollow Lane, Broomfield	9.76	Agricultural land	228	Unsuitable for allocation
CFS157	Land North West of Pennyfields, Parsonage Green, Broomfield	46.33	Agricultural land	971	Unsuitable for allocation
CFS181	Land North and South of Brick Barns Farm, Broomfield	156.17	Agricultural land, farm buildings, playing fields	2040	Partly suitable for allocation (Stacey's Farm complex only – approx. 1ha) ¹⁷
CFS183	Land North of Newlands Spring and South West of Broomfield Village, Chignall and Broomfield	62.93 (56.26 in Broomfield)	Agricultural land	1317	Partly suitable for allocation

¹⁵ CCC or landowner measurement

¹⁶ Where the site was assessed through the SLAA, or the site promoter has indicated the scale of proposed development, this capacity has been used. Where this information has not been provided, the indicative capacity has been calculated according to the approach set out in Paragraph 3.12 of this report.

¹⁷ Only the Stacey's Farm complex is considered potentially suitable for allocation. The remainder of the site is considered unsuitable. See detailed assessment of CFS181 and CFS78 for further detail.

Site Ref.	Location/ description	Site area (ha) ¹⁵	Current land use	Site Capacity ¹⁶	Assessment of suitability for allocation
CFS209	Land east and West of Beaumont Otes, Chignal Road, Chignal Smealy	32.3 (9 in Broomfield)	Agricultural land	950	Unsuitable for allocation
CFS211	Campion Farm, Gutters Lane, Broomfield	2.48	Greenfield, equestrian centre, outbuildings, residential	65	Potentially suitable for allocation
CFS212	Land adjacent to Campion Farm, Saxon Way, Broomfield	5.4	Greenfield	189	See BNP3 assessment
CFS219	Land North of Cricketers Close, Broomfield	9.75	Agricultural land	202	Partly suitable for allocation
CFS277	187 Main Road, Broomfield	1.52	Greenfield, car parking	32	See BNP2 assessment
15SLAA13	Land Opposite 19 to 23 Church Green, Broomfield	3.89	Greenfield, grazing land	88	Unsuitable for allocation Potentially suitable for Local Green Space designation
15SLAA47	Sports Centre, Partridge Green, Broomfield	12.7	Playing fields	312	Unsuitable for allocation
17SLAA19	Land East of Broomfield Library, 180 Main Road	0.52	Greenfield	17	See BNP1 assessment
18SLAA07	Footpath Rear of Quilp Drive	5.64	Agricultural land	138	See BNP5 assessment
18SLAA08	Land North of Oat Leys	1.91	Agricultural land	43	Unsuitable for allocation
18SLAA11	Land South West of Broomfield Place, Main Road	19.5	Agricultural land	613	Partly suitable for allocation
18SLAA14	Land North of the Larthings	10.92 (4.25 in Broomfield)	Agricultural land	268	Unsuitable for allocation
BNP1	Land at Brooklands	5.93	Residential, offices, greenfield	177	Partly suitable for allocation
BNP2	Land adjacent to Broomfield Place	2.57	Residential, car park and pasture	60-80	Partly suitable for allocation
BNP3	Saxon Way	6.15	Agricultural buildings and farmland	80	Potentially suitable for allocation
BNP4	Land at Roselawn Farm	19.9			Partly suitable for allocation
BNP5	Land at Patching Hall Lane	8.46	Agricultural land	171	Suitable for allocation
BNP6	Land West of Broomfield, Church Green	13.6	Agricultural land	50-150	See CFS181 assessment

Site Ref.	Location/ description	Site area (ha) ¹⁵	Current land use	Site Capacity ¹⁶	Assessment of suitability for allocation
BNP7	Land East of Broomfield Library, 180 Main Road, Broomfield	0.44	Greenfield	12	See BNP1 assessment

6. Conclusions

- 6.1 Broomfield Parish Council is preparing a Neighbourhood Plan to shape the future growth of Broomfield in the context of the adopted Chelmsford Core Strategy and the emerging Chelmsford Local Plan. Broomfield is classified as a Key Defined Settlement in the adopted Core Strategy, and as a Key Service Settlement in the emerging Local Plan. The spatial strategy in the emerging plan directs growth to the higher order settlements, including the Key Service Settlements outside the Green Belt and development in these settlements will be supported provided it respects existing settlement patterns and avoids sprawl and coalescence.
- 6.2 Broomfield is expected to deliver approximately 200 homes over the period of the emerging Local Plan through its share of a strategic allocation north of Broomfield Hospital. Beyond this allocation, no specific housing requirement has been set for the parish and it is not imperative that the Neighbourhood Plan allocates sites for development. However, the Parish Council seeks to identify sites which may be suitable for allocation in order to guide development towards locations which will preserve and enhance the setting of the village of Broomfield. Preference may be given to development proposals which have the potential to contribute towards infrastructure identified as important through the Neighbourhood Plan consultation process, including active travel provision and community facilities.
- 6.3 The assessment of sites in Broomfield found that, subject to evidence of the need for development, one site is suitable for allocation in the Neighbourhood Plan, a further 12 sites are potentially suitable for residential allocation either in their entirety or in part, and an additional site is considered potentially suitable for allocation for business and commercial use. Of these, two sites have the potential to enable the delivery of cycling infrastructure which could increase connectivity with neighbouring parishes and Chelmsford, and three are identified as having the potential to deliver community benefits including open space and social facilities.
- 6.4 Nine sites were found to be unsuitable for allocation on the grounds of availability, sustainability and/or potential adverse impacts on the landscape and the environment. However, two of these sites may be suitable for designation as Local Green Space in the Neighbourhood Plan due to their potential environmental value and their existing use by the local community.

Next Steps

- 6.5 Site-specific recommendations on next steps are provided in **Appendix A** of this report. From the shortlist of suitable sites, the Parish Council should engage with CCC and the community to select sites for allocation in the NP which best meets the identified need for affordable housing and the objectives of the NP.
- 6.6 The site selection process should be based on the following:
 - The findings of this site assessment;
 - Discussions with the planning authority;
 - The extent to which the sites support the vision and objectives for the NP;
 - Whether the number of homes to be allocated is proportionate in terms of need and is wellrelated to the existing settlement and infrastructure;
 - The potential for the sites to meet identified infrastructure needs of the community; and
 - Neighbourhood Plan conformity with strategic Local Plan policy.

Viability

6.7 The Parish Council should be able to demonstrate that the sites are viable for development, i.e. that they are financially profitable for the developer. It is recommended that the Parish Council discusses site viability with CCC. It is suggested that any landowner or developer promoting a

site for development should be contacted to request evidence of viability, e.g. a site financial viability appraisal.

Appendix A Site Assessment Summary Tables

Site reference	Site Name	Broomfield SLAA reference(s) ¹⁸
CFS26	New Build at Paglesham House, Hollow Lane, Broomfield	21
CFS26 New Build at Paglesham House, Hollow Lane, Broomfield Google Earth © 2018 Google		
Site Area (ha)	0.15	
Description	Residential	
Relevant Planning Policy	Adopted Policy DC11 – Replacement Dwellings and Countryside Adopted Policy DC12 – Infilling in the Countryside Emerging Policy CO4 – New Buildings and Structure	-
Planning Permissions /	19/01211/FUL – Demolition of existing dwelling and of	
planning history	of two replacement dwellings. Permitted September 2	
SLAA conclusions	Site performs well against suitability, availability criteria. The SLAA does not identify significant suitability consthat the site is outside the urban area or any Defined Suitable Available	straints although it notes
Landscape appraisal	Located in Area E, which has the potential to accomm	
conclusions	development, for example redevelopment/expansion	

¹⁸ See Figure 5.1

	complexes and low rise/low density development which conserves parkland character.
Other relevant information	N/A
Conclusions and Recommendations	The site is not considered available for allocation in the Neighbourhood Plan. Planning permission has recently been granted for the construction of replacement dwellings on the site and it is therefore no longer considered available.
Next steps	N/A

Site reference	Site Name	Broomfield SLAA reference(s) ¹⁹
CFS53	Land east of Main Road, Broomfield	24, 26, 27, 28
CFS53 Land east of Main Road, Broomfield Broomhall Rd Ceptier Ave Butters close Butters close Google Earth 2018 Google Vallems Rd COLUMN Conditions Column C		Be(stest), and the state of the
Site Area (ha)	15.4	
Description	Agricultural land, with some residential development a site adjacent to the B1008 (Main Road)	t the western edge of the
Ownership / intentions for future use of the site	Unknown	
Relevant Planning Policy	Adopted Policy DC2 – Managing Development in the Ometropolitan Green Belt Emerging Policy CO3 – New Buildings and Structures	
Planning Permissions / planning history	No recent or relevant planning history.	
SLAA conclusions	Discounted as within Green Wedge. Performs well against suitability, availability and active of Suitability constraints. The SLAA identifies a number of suitability constraints. Flood Risk Zones 2 and 3 (although a significant part is and some ground condition treatment is expected to be also partially within a Local Wildlife Site buffer zone, as adjacent to the Defined Settlement Boundary. Suitable Available	. Part of the site is within s within flood zone 1), e required. The site is
Landagens servettet	Located in Areas A and B, which are especially sensiti	
Landscape appraisal conclusions	retained as open countryside. Neither area is consider for residential development.	

¹⁹ See Figure 5.1

Other relevant information	The undeveloped greenfield part of the site corresponds with CFS62. The site falls partly in a Critical Drainage Area identified by Essex County Council. High pressure gas mains cross the northeastern part of the site.
Conclusions and Recommendations	The site is considered partly suitable for allocation in the Neighbourhood Plan. The site boundary includes previously developed land along the B1008 (Main Road) which is currently within the Defined Settlement Boundary. Subject to availability of the site, and to conformity with Local Plan policy, this may be suitable for redevelopment. The remainder of the site is outside but adjacent to the Defined Settlement Boundary and within the Green Wedge. While the Green Wedge designation does not preclude all development, it does limit the type of development which is acceptable, and any allocation should reflect the criteria set out in Policy CO3 of the emerging Local Plan. It is likely that any development which extends eastwards of the existing development to the south would conflict with the purposes of the Green Wedge designation since it would decrease the separation between Broomfield and the new extension to Chelmsford east of the A130 (Essex Regiment Way). The far eastern edge of the site where it borders the River Chelmer is also potentially unsuitable due to the risks of surface water and fluvial flooding. The western edge of the site is in a Critical Drainage Area, indicating a higher risk of surface water flooding, and mitigation is likely to be required. There may be potential for limited development within the two fields on the western edge of the site, subject to establishing suitable access and the provision of appropriate screening to reduce visual impact from across the Chelmer Valley. This would need to be considered in light of the conclusions of the Landscape Appraisal, which suggests that development at this location is unsuitable.
Next steps	Consider whether partial allocation of the site would be acceptable despite the potential conflict with the conclusions of the Landscape Appraisal. Verify land ownership, as this site has also been promoted as CFS62 and CFS219 with slightly different boundaries. Engage with the landowner to determine whether the site is still available, and if they would be willing to accept development of a smaller part of the site than that promoted via the Local Plan Call for Sites for the uses set out in Policy CO3 of the emerging Local Plan.

Site reference	Site Name	Broomfield SLAA reference(s) ²⁰
CFS62	Land north of Cricketers Close, Broomfield	24, 26
CFS62 Land north of Cricketers Close, Broomfield Broomhall Fd Broomhall Fd Google Farth 2018 Congret White and the Congretation of the Congret		400 m
Site Area (ha)	14.9	
Description	Agricultural land, not previously developed.	
Ownership / intentions for future use of the site		
Relevant Planning Policy	Adopted Policy DC2 – Managing Development in the Coul Metropolitan Green Belt Emerging Policy CO3 – New Buildings and Structures in the	
Planning Permissions / planning history	No recent or relevant planning history.	
SLAA conclusions	Discounted as within Green Wedge. Performs well against suitability, availability and achie The SLAA identifies a number of suitability constraints. Pa Flood Risk Zones 2 and 3 (although a significant part is wi some ground condition treatment is expected to be require partially within a Local Wildlife Site buffer zone, and it is of Defined Settlement Boundary. Suitable Available	ort of the site is within thin flood zone 1), and ed. The site is also
Landscape appraisal conclusions	Located in Areas A and B, which are especially sensitive a as open countryside. Neither area is considered to have the development.	
Other relevant information	The site corresponds with the undeveloped eastern portion	n of CFS53.

²⁰ See Figure 5.1

	The site is partly within a Critical Drainage Area identified by Essex County Council.		
	High pressure gas mains cross the northeastern part of the site.		
	The site is considered partly suitable for allocation in the Neighbourhood Plan.		
Conclusions and Recommendations	The site is adjacent to the Defined Settlement Boundary and within the Green Wedge. While the Green Wedge designation does not preclude all development, it does limit the type of development which is acceptable, and any allocation should reflect the criteria set out in Policy CO3 of the emerging Local Plan.		
	It is likely that any development which extends eastwards of the existing development to the south would conflict with the purposes of the Green Wedge designation since it would decrease the separation between Broomfield and the new extension to Chelmsford east of the A130 (Essex Regiment Way). The far eastern edge of the site where it borders the River Chelmer is also potentially unsuitable due to the risks of surface water and fluvial flooding. The western edge of the site is in a Critical Drainage Area, indicating a higher risk of surface water flooding, and mitigation is likely to be required.		
	There may be potential for limited development within the two fields on the western edge of the site, subject to establishing suitable access and the provision of appropriate screening to reduce visual impact from across the Chelmer Valley. This would need to be considered in light of the conclusions of the Landscape Appraisal, which suggests that development at this location is unsuitable.		
Next steps	Consider whether partial allocation of the site would be acceptable despite the potential conflict with the conclusions of the Landscape Appraisal.		
	Verify land ownership, as this site has also been promoted as CFS53 and CFS219 with slightly different boundaries.		
	Engage with the landowner to determine whether the site is still available, and if they would be willing to accept development of a smaller part of the site than that promoted via the Local Plan Call for Sites for the uses set out in Policy CO3 of the emerging Local Plan.		

Site reference	Site Name	Broomfield SLAA reference(s) ²¹	
CFS78	Staceys, School Lane, Broomfield	10, 11, 12	
CFS78 Staceys, School Lane, Broomfield Google Earth		Elm-Glo.	
© 2018 Google		500 m	
Site Area (ha)	48.6		
Description	Agricultural land, with farmhouse and agricultural buildings in centre of site.		
Ownership / intentions for future use of the site			
Relevant Planning Policy	Adopted Policy DC2 – Managing Development in the Countryside Beyond the Metropolitan Green Belt Adopted Policy DC11 – Replacement Dwellings and Buildings in the Countryside Adopted Policy DC12 – Infilling in the Countryside Emerging Policy CO4 – New Buildings and Structures in the Rural Area		
Planning Permissions / planning history	No recent or relevant planning history.		
SLAA conclusions	Site faces some suitability constraints but performs well against availability and achievability criteria. The SLAA identifies a number of suitability constraints, including its location within a Mineral Safeguarding Area and the presence of a Grade II listed building within the site boundary. It is also noted that the site is adjacent to a registered park and garden, although this does not appear to be consistent with the information provided through Natural England's Magic mapping. Suitable Available Achievable		

²¹ See Figure 5.1

Landscape appraisal conclusions	Located in Areas E, F and G. There is potential for low-level development in area E, including redevelopment of farm complexes, but areas F and G are both considered unsuitable for residential and commercial development.		
Other relevant information	Portion of site outlined in blue corresponds to Broomfield SLAA site 11. Portion of site outlined in yellow corresponds to Broomfield SLAA site 12. Site forms part of CFS181.		
Conclusions and Recommendations	The site is considered partly suitable for allocation in the Neighbourhood Plan.		
	The site falls entirely within the defined Rural Area and is therefore subject to the constraints of Policy CO4 in the emerging Local Plan which restricts the level and type of development which is acceptable. It is likely that development on the fields which form the majority of the site would have an adverse impact on the character of the landscape which has been identified as sensitive in the Landscape Appraisal.		
	Redevelopment of Stacey's Farm (outlined in blue) would be in line with the Landscape Appraisal, and this part of the larger site could be allocated in the Neighbourhood Plan for small-scale development or conversion of existing outbuildings. Any allocation should reflect the criteria set out in emerging Local Plan policy CO5 section B, as well as the presence of heritage assets and the suitability of the existing access from School Lane, which is narrow and partly unpaved.		
Next steps	Consider whether allocation of Stacey's Farm for small-scale redevelopment would be acceptable.		
	Confirm land ownership given the site has also been promoted separately as CFS181.		
	Engage with the landowner to determine whether the site is still available, and if they would be willing to accept allocation of a small part of the site while leaving the remainder in agricultural use.		

Site reference	Site Name	Broomfield SLAA reference(s) ²²	
CFS124	Land Opposite Mid Essex Gravel Pits Ltd, Essex Regiment Way, Little Waltham	25	
CFS124 Land Opposite Mid Essex Gravel Pits Ltd, Essex Regiment Way, Little Waltham Google Earth		300 m	
Site Area (ha)	7.58 (of which 3.32ha in Broomfield Parish)		
Description	Woodland.		
Ownership / intentions for future use of the site	Site is being promoted for open space / sports provision.		
Relevant Planning Policy	Adopted Policy DC2 – Managing Development in the Countryside Beyond the Metropolitan Green Belt Emerging Policy CO3 – New Buildings and Structures in the Green Wedge		
Planning Permissions / planning history	No recent or relevant planning history.		
SLAA conclusions	Discounted as within Green Wedge Site faces significant suitability constraints but performs well against availability and achievability criteria. The SLAA identifies a range of suitability constraints, including its location outside any Defined Settlement Boundary, the potential requirement for ground treatment on part of the site, a group TPO covering the whole site, and bad neighbours (although it is noted this could be mitigated). The site is partially within a Local Wildlife Site, and 10-25% of the site is within Flood Zone 3a. Suitable Available Achievable		
Landscape appraisal conclusions	Located in Area A, which is not considered to have development. The valley slopes are visually sensit	e capacity for residential	

²² See Figure 5.1

	slopes, with the eastern slopes forming a rural woodland setting to Broomfield village.
Other relevant information	Site area crosses parish boundary - area shaded in yellow is within neighbouring parish of Little Waltham.
	The site is not considered suitable for allocation in the Neighbourhood Plan. Given the numerous environmental and policy constraints, the uneven ground and the noticeable east-west slope, the site is unlikely to be suitable for residential allocation.
Conclusions and Recommendations	However, it is potentially suitable for designation as Local Green Space. There is an existing public right of way, and the site is adjacent to a Local Nature Reserve and partly within a Local Wildlife Site, indicating it already contributes to the purposes of the Green Wedge designation by providing recreational opportunities and wildlife corridors. Its location close to the new development east of the A130 means it has the potential to serve as valued greenspace for new residents, although consideration may need to be given to improving the existing access.
Next steps	If the site is considered for Local Green Space designation, prepare supporting evidence to demonstrate its value to the community and engage with the landowner to determine if access and rights of way within the site can be improved.

Site reference	Site Name	Broomfield SLAA reference(s) ²³			
CFS135	Land north of The Old Coal Yard, Little Waltham	37			
CFS135 Land north of The Old Coal Yard, Little Waltham Google Earth 2018 Google	0.38	200 m			
Site Area (ha) Description	Greenfield site, currently overgrown and with some evide being deposited on site.	ence of building waste			
Ownership / intentions for future use of the site	Site is being promoted for B1 use.				
Relevant Planning Policy	Adopted Policy DC2 – Managing Development in the Co Metropolitan Green Belt Emerging Policy CO3 – New Buildings and Structures in				
Planning Permissions / planning history	No recent or relevant planning history.	_			
SLAA conclusions	Discounted as within Green Wedge. Site performs well against suitability and availability significant achievability constraints. The SLAA identifies a number of constraints, including p listed cottages on the other side of Back Lane, the potentreatment, and the site's location outside any Defined Seurban area. Suitable Available Available	roximity to Grade II Itial need for ground			
Landscape appraisal conclusions	Within Area B, which is considered unsuitable for resider development due to its unspoilt rural character and its roassociation between Broomfield and the Chelmer Valley	le in reinforcing the			

²³ See Figure 5.1

Other relevant information	
	The site is considered potentially suitable for allocation in the Neighbourhood Plan.
Conclusions and Recommendations	Although the site sits within an area identified as sensitive in the Landscape Appraisal, it is potentially suitable for development without adversely affecting the purpose of the Green Wedge or contributing to coalescence. The site has existing screening to the east in the form of a large bund acting as a buffer to the A130 (Essex Regiment Way), and the open western edge has the potential to be screened through the planting of hedges along Little Waltham Road.
	Policy CO3 of the emerging Local Plan only supports the expansion of an existing business within the Green Wedge where it can be demonstrated that there is a justified need, and while the site could be developed as commercial units at a similar scale to those which occupy the old coal yard immediately to the south this would need to be justified in the context of this policy.
Next steps	Engage with the landowner and CCC to determine whether the proposed use of the site would accord with emerging Local Plan policy CO3 and whether an employment allocation would be supported.

Site reference	Site Name Broomfield SLA reference(s) ²⁴					
CFS153	206 and 208 Main Road, Broomfield 29					
CFS153 206 and 208 Main Road, Broomfield						
Google Earth	8100g	100 m				
Site Area (ha)	0.43					
Description	Residential dwellings with outbuildings.					
Ownership / intentions for future use of the site	Site is being promoted for employment uses and subject application for change of use of outbuildings to offices.					
Relevant Planning Policy	Adopted Policy DC2 – Managing Development in the Cou Metropolitan Green Belt Emerging Policy CO3 – New Buildings and Structures in					
Planning Permissions / planning history	19/00770/LBC – Pending consideration for alterations, exuse of four outbuildings to B1 (office use)	tensions and change of				
	Site performs well against availability criteria, but fac constraints and significant achievability constraints.	es some suitability				
SLAA conclusions	The SLAA identifies several constraints. The site is entire Habitat (wood-pasture and parkland), and a TPO is prese adjacent to a Grade II listed building (Brooklands) and loc	ent on site. It is also cal listing to the east.				
		chievable				
Landscape appraisal conclusions	Within Area B, considered unsuitable for residential or co due to the risk of undermining the unspoilt rural character association of Broomfield with the Chelmer Valley.					
Other relevant information	Forms part of larger site BNP1					
Conclusions and Recommendations	Conclusions and recommendations are provided in the as	ssessment of BNP1.				

²⁴ See Figure 5.1

Next steps	N/A
Next steps	11/7

Site reference	Site Name Broomfield SLAA reference(s) ²⁵					
CFS154	Land East of Broomfield Library, 180 Main Road, Broomfield 31, 33, 34					
CFS154 Land East of Broomfield Library, 180 Main Road, Broomfield Google Earth						
© 2018 Google		100 m				
Site Area (ha)	0.44 Greenfield, former parkland/garden associated with Broo	oklanda Hausa				
Description Ownership / intentions for future use of the site	Unknown	okialius House.				
Relevant Planning Policy	Adopted Policy DC2 – Managing Development in the Co Metropolitan Green Belt Emerging Policy CO3 – New Buildings and Structures in					
Planning Permissions / planning history	No recent or relevant planning history.	J				
SLAA conclusions	Discounted as within Green Wedge. Site performs well against suitability, availability and The SLAA notes that the site is outside the Broomfield D Boundary. Suitable Available	-				
Londonno orrarisal	Within Area B, considered unsuitable for residential or co	ommercial development				
Landscape appraisal conclusions	due to the risk of undermining the unspoilt rural characte association of Broomfield with the Chelmer Valley.					
Other relevant information	Forms part of larger site BNP1					
Conclusions and Recommendations	Conclusions and recommendations are provided in the assessment of BNP1.					
Next steps	N/A					

²⁵ See Figure 5.1

Site reference	Site Name Broomfield SLAA reference(s) ²⁶					
CFS156	Land South West of 2 Scotts Green, Hollow Lane, Broomfield	17, 19, 20				
CFS156 Land South West of 2 Scotts Green, Hollow Lane, Broomfield Google Earth		School Control				
Site Area (ha)	9.76					
Description	Agricultural land.					
Ownership / intentions for future use of the site	Unknown					
Relevant Planning Policy	Adopted Policy DC2 – Managing Development in the Countryside Beyond the Metropolitan Green Belt Emerging Policy CO4 – New Buildings and Structures in the Rural Area					
Planning Permissions / planning history	No recent or relevant planning history.					
SLAA conclusions	The SLAA identifies the potential requirement for grounsite, as well as a TPO outside the southern boundary.	d treatment on part of				
Landscape appraisal conclusions	Most of the site is within Area E, which has limited capa beyond low level development or redevelopment of exist small area at the south of the site falls within Area D, which is the side of the site falls within Area D, which is the sense of separation beto the chelmsford and should reinforce the village green charter.	sting farm complexes. A hich has some capacity d. New development in this ween Broomfield and				

²⁶ See Figure 5.1

Other relevant information	A small part of the site overlaps with 18SLAA07. Site forms part of CFS183. The site is partly within a Critical Drainage Area identified by Essex County Council.
Conclusions and Recommendations	The site is not considered suitable for allocation in the Neighbourhood Plan. The majority of the site is unsuitable for allocation since it is in open countryside and outside the urban area. The Landscape Appraisal suggests that it is largely unsuitable for residential or commercial development, and allocation of any part of the site for development would create a pattern of development which is unconnected to the existing urban area. The southern part of the site is in a Critical Drainage Area, indicating a higher risk of surface water flooding, and mitigation is likely to be required. A separate site (18SLAA07) covers a small part of this site and extends southwards to meet the existing built-up area – it is recommended that any allocation in this location reflects the boundaries of 18SLAA07.
Next steps	N/A

Site reference	Site Name Broomfield SLAA reference(s) ²⁷				
CFS157	Land North West of Pennyfields, Parsonage Green, Broomfield	10			
CFS157 Land North West of Pennyfields, Parsonage Green, Broomfield Google Earth 2018 Google Site Area (ha)	46.33	Signal and			
Description	Agricultural land				
Ownership / intentions for future use of the site	Unknown.				
Relevant Planning Policy	Adopted Policy DC2 – Managing Development in the Countryside Beyond the Metropolitan Green Belt Emerging Policy S2 – Securing Sustainable Development Emerging Policy CO4 – New Buildings and Structures in the Rural Area				
Planning Permissions / planning history	No recent or relevant planning history.				
	Site performs well against suitability, availability and achievability criteria.				
SLAA conclusions	The SLAA identifies the site as being wholly or partially within Mineral Safeguarding Area and adjacent to Grade II listed Stacey's Farm.				
		chievable			
Landscape appraisal conclusions	Located in Areas E, F and G. There is potential for low-leve E, including redevelopment of farm complexes, but areas F considered unsuitable for residential and commercial devel	and G are both			
Other relevant information	The site is similar to CFS78 but excludes the Stacey's Farm complex which is the only previously developed land within the larger site boundary.				
Conclusions and Recommendations	The site is not considered suitable for allocation in the	Neighbourhood Plan.			

²⁷ See Figure 5.1

	Although the site is adjacent to the Defined Settlement Boundary, it is unsuitable for allocation since extension to this part of Broomfield would represent an unsustainable pattern of development and would reduce openness. Development is unlikely to be supported under emerging Local Plan Policy CO4 since it would have an adverse impact on the character of the landscape identified in the Landscape Appraisal.
Next steps	N/A

Site reference	Site Name Broomfield SLA. reference(s) ²⁸					
CFS181	Land No	1, 2, 3, 4, 5, 7, 8, 10, 11, 12, 13, 19				
CFS181 Land North and South of Brick Barns Farm, Broomfield	Moomouse Lo	enuron-Ave			Beistoade Farmung	
Google Earth 2018 Google Site Area (ha)	156.17		Ridley-Rd		ATSU N	
Description	Largely agricultural land but includes farm complex (Stacey's Farm) in southern parcel and playing fields in western half of northern parcel.					
Ownership / intentions for future use of the site	Unknown, although part of the site is allocated in the emerging Local Plan for residential development.					
Relevant Planning Policy	Adopted Policy DC2 – Managing Development in the Countryside Beyond the Metropolitan Green Belt Adopted Policy DC11 – Replacement Dwellings and Buildings in the Countryside Adopted Policy DC12 – Infilling in the Countryside Emerging Policy S2 – Securing Sustainable Development Emerging Policy CO4 – New Buildings and Structures in the Rural Area Emerging Policy CO5 – Infilling in the Green Belt, Green Wedge and Rural Area					
Planning Permissions / planning history	No recent or relevant planning history with the exception of an application for Environmental Impact Assessment scoping opinion for development of Strategic Growth Site 6 in the emerging Local Plan (shaded blue).					
	Site performs	s well against	suitability, av	ailability and	achievability criteria.	
SLAA conclusions	The SLAA identifies the site as being within a Mineral Safeguarding Area. Suitable Available Achievable					
Landscape appraisal conclusions	The site spans Areas E, F, G and H. There is potential for low-level development in area E, including redevelopment of farm complexes, but areas F and G are both considered unsuitable for residential and commercial development.					

²⁸ See Figure 5.1

	Area H covers the part of the site allocated as Strategic Growth Site 6 in the emerging Local Plan. The study concludes that development along the western edge of this allocation should be loose and at low density to reduce impact on the open landscape of the Pleshey Farmland Plateau (Area G).
Other relevant information	Part of the site (shaded blue) is allocated as Strategic Growth Site 6 in emerging Local Plan. A smaller parcel of the site was promoted through the NP Call for Sites but no site boundary has been provided – an approximate boundary is shown in white in the site plan. The site is partly within a Critical Drainage Area identified by Essex County Council. A high-pressure gas main crosses the central parcel of the site, running west-southwest from Broomfield Hospital.
	Despite the name given to the site, Brick Barns Farm is approximately 1500m to the southwest of the site boundary, in Chignal Parish.
	The site is considered partly suitable for allocation in the Neighbourhood Plan (Stacey's Farm only – approx. 1ha of entire site)
	There is potential for small-scale redevelopment at Stacey's Farm, which is also included within site CFS78 – more details are provided on pp.34-35 of this report.
	The remainder of the site has limited suitability for development. It is formed of open agricultural land, much of which is currently inaccessible, and development would create an unsustainable pattern of development away from the existing built-up area. Much of the site is within areas identified as having little or no capacity for development in the Landscape Appraisal, and it is unlikely that development would be supported under emerging plan Policy CO5.
Conclusions and Recommendations	Part of the site is allocated for development in the emerging Local Plan and is therefore unsuitable for allocation within the Neighbourhood Plan. This area is shaded in blue on the site plan.
	A large part of the centre of the site is within a Critical Drainage Area which extends west from the village of Broomfield and which indicates a higher risk of surface water flooding. Mitigation is likely to be required for any development on this part of the site.
	A smaller parcel of the site was promoted through the NP Call for Sites. No site boundary was provided alongside the submission, but it is believed to be correspond to the area shaded in white in the site plan. This part of the site is not considered suitable since it forms an important part of the setting of the Broomfield Conservation Area and development is likely to have an adverse impact on heritage assets, access to the countryside to the west of the village, and visual amenity.
Next steps	Consider whether allocation of Stacey's Farm for small-scale redevelopment would be acceptable.
	Confirm land ownership given the site has also been promoted separately as CFS78.
	Engage with the landowner to determine whether the site is still available, and if they would be willing to accept allocation of a small part of the site while leaving the remainder in agricultural use.
	Confirm boundaries of the smaller site (shaded white) promoted through the Neighbourhood Plan Call for Sites.

Site reference	Site Name Broomfield SLAA reference(s) ²⁹				
CFS183	Land North of Newlands Spring and South West of Broomfield Village, Chignall and Broomfield ,22				
CFS183 Land North of Newlands Spring and South West of Broomfield Village, Chignall and Broomfield	Gelese Shiother Control of the Contr	Revi-Rd Resilent Carry			
Google Earth Site Area (ha)	62.93 (of which 56.26ha in Broomfield Parish)	Burnside Genways			
· · ·	Agricultural land				
Description Ownership / intentions for	Ayrıcultulal larıtı				
Ownership / intentions for future use of the site	Unknown				
Relevant Planning Policy	Adopted Policy DC2 – Managing Development in the Cou Metropolitan Green Belt Emerging Policy CO4 – New Buildings and Structures in				
Planning Permissions / planning history	No recent or relevant planning history.				
SLAA conclusions	Site performs well against suitability, availability and The SLAA identifies a number of constraints, including th Mineral Safeguarding Area and a final stage sand and gra are several TPOs on site, as well as four potential archae eastern parcel (south of Broomfield / west of the B1008). buildings adjacent to the site. Suitable Available A	e site's location within a avel buffer area. There eological sites within the			
Landscape appraisal conclusions	Most of the site is within Area E, which has limited capacibeyond low level development or redevelopment of existi southernmost part of the central parcel falls within Area E capacity for residential development associated with Che development in this area should avoid reducing the sense	ity for development ng farm complexes. The D, which has some llmsford. New			

²⁹ See Figure 5.1

	Broomfield and Chelmsford and should reinforce the village green character of Scot's Green.
Other relevant information	Site area crosses parish boundary - area shaded in yellow is within neighbouring parish of Chignal. Part of the site is within a Critical Drainage Area identified by Essex County Council.
	The site is considered partly suitable for allocation in the Neighbourhood Plan.
Conclusions and Recommendations	The majority of the site is unsuitable for development due to the potential for encroachment into open countryside and possible impact on the setting of heritage assets, particularly in the eastern parcel. However, the land between Oat Leys and the site currently being developed north of Copperfield Road may make a suitable allocation which would continue the line of development and form a defined edge to the Chelmsford urban area. This area has been promoted separately through the SLAA as 18SLAA07 and through the NP Call for Sites as BNP5. It is recommended that any allocation of this land follows the boundaries proposed under BNP5.
	The southern edge of the site is within a Critical Drainage Area which extends north from the existing built-up area and which indicates a higher risk of surface water flooding. Mitigation is likely to be required for any development on this part of the site.
Next steps	See the recommendations set out under BNP5.

Site reference	Site Name	Broomfield SLAA reference(s) ³⁰		
CFS209	Land east and West of Beaumont Otes, Chignal Road, Chignal Smealy			
CFS209 Land east and West of Beaumont Otes, Chignal Road, Chignal Smealy Google Earth		Soo m		
Site Area (ha)	32.3 (of which 9ha in Broomfield Parish)			
Description	Agricultural land.			
Ownership / intentions for future use of the site	Site is being promoted for mixed-use including residentia	al and employment uses.		
Relevant Planning Policy	Adopted Policy DC2 – Managing Development in the Co Metropolitan Green Belt Emerging Policy S2 – Securing Sustainable Developmer Emerging Policy CO4 – New Buildings and Structures in	nt		
Planning Permissions / planning history	No recent or relevant planning history.			
SLAA conclusions	Site performs well against suitability, availability and The SLAA identifies several constraints, including the po ground treatment on part of site, its location outside a De Boundary, and its location wholly or partially within Miner and wholly or partially within Flood Zone 2. Suitable Available Available	tential requirement for sfined Settlement		
Landscape appraisal	The site is within Area E, which has limited capacity for c			
conclusions	level development or redevelopment of existing farm con			
Other relevant information	Site area crosses parish boundary - area shaded in yello parish of Chignal.	w is within neighbouring		

³⁰ See Figure 5.1

	The site is not considered suitable for allocation in the Neighbourhood Plan.
Conclusions and Recommendations	The site is unconnected to the existing urban area, and it is within an area identified as having little capacity for development in the Landscape Appraisal. It is unlikely that development would be supported under emerging plan Policy CO4 due to the potential adverse impact on the landscape, and the site is considered unsuitable for allocation in the Neighbourhood Plan.
Next steps	N/A

Site reference	Site Name Broomfield SLAA reference(s) ³¹		
CFS211	Campion Farm, Gutters Lane, Broomfield	36	
CFS211 Campion Farm, Gutters Lane, Broomfield	Stead		
Google Earth Site Area (ha)	2.48	200 m	
Description	Greenfield, currently in use as equestrian centre, asso residential dwelling.	ciated outbuildings and	
Ownership / intentions for future use of the site	Unknown		
Relevant Planning Policy	Adopted Policy DC2 – Managing Development in the Ometropolitan Green Belt Emerging Policy CO3 – New Buildings and Structures		
Planning Permissions / planning history	No recent or relevant planning history.		
SLAA conclusions	Discounted as within Green Wedge. Site performs well against suitability, availability a The SLAA identifies the site as falling within the final s buffer zone. Suitable Available	-	
Landscape appraisal conclusions	Within Area C, which plays an important role in the set reinforcing separation from Chelmsford. Opportunity for extension to the built-up area due to the presence of h Roselawn Farm, as long as new development does not ground. New development should be rural in character may present opportunities for improved access into the	tting of Broomfield and in or carefully designed iigher land south of ot extend onto this higher r along its outer edge and	

³¹ See Figure 5.1

Other relevant information	
	The site is considered potentially suitable for allocation in the Neighbourhood Plan. Although the Landscape Appraisal suggests that small-scale development in this area may be acceptable, this site on its own is not considered to be suitable for allocation. The existing access would require improvement, and development at this location could result in a prominent and isolated incursion into the Green Wedge.
Conclusions and Recommendations	However, the land immediately to the north is also being promoted (as CFS212 and BNP3), and the inclusion of Roselawn Farm within the Chelmsford urban area in the emerging Local Plan means that these two sites in combination could be suitable for allocation as they would have the potential to create a more coherent extension to the urban area.
	The site is entirely within the Green Wedge, and while this designation does not preclude all development, it does limit the type of development which is acceptable. Any allocation should reflect the criteria set out in Policy CO3 of the emerging Local Plan, and it is recommended that the guidance set out in the Landscape Appraisal is incorporated into the Neighbourhood Plan policy should the site be allocated.
Next steps	Consider whether allocation of this site would be acceptable in light of the conclusions of the Landscape Appraisal. Engage with CCC to determine whether allocation would be supported under Policy CO3 of the emerging Local Plan, and with the landowner to determine if the site is still available and whether they would be willing to develop the site in
•	line with the requirements of Policy CO3. Engage with the promoters of this site and BNP3 to determine whether opportunities exist to provide a north-south cycle route running across both sites, and to explore the possibility of creating a single allocation covering both landholdings.

Site reference	Site Name Broomfield SLAA reference(s) ³²				
CFS212	Land adjacent to Campion Farm, Saxon Way, Broomfield 35				
CFS212 Land adjacent to Campion Farm, Saxon Way, Broomfield	Ruste Ruster Rus				
Google Earth	in the second se	itea		Å _N	
Site Area (ha)	5.4			300 m	
Description	Greenfield si	te formerly used for grave	l extraction.		
Ownership / intentions for future use of the site	Residential and open space.				
Relevant Planning Policy	Metropolitan	cy DC2 – Managing Deve Green Belt licy CO3 – New Buildings			
Planning Permissions / planning history	No recent or	relevant planning history.			
CLAA conductors	Discounted as within Green Wedge. Site performs well against suitability and achievability criteria but faces some availability constraints. The SLAA identifies several suitability constraints, including the potential requirement for ground treatment on part of the site, presence of archaeology,				
SLAA conclusions	sand and gra (AECOM not nearest (New	a registered park and gard vel buffer zone. e: there is no registered p v Hall School) is approxim	ark and garden clo ately 2km to the w	ose to the site – the est-northwest)	
	Suitable	Available	A	chievable	

³² See Figure 5.1

Landscape appraisal conclusions	Within Area C, which plays an important role in the setting of Broomfield and in reinforcing separation from Chelmsford. Opportunity for carefully designed extension to Broomfield due to the presence of a small knoll of higher land south of Roselawn Farm, as long as new development does not extend onto this higher ground. New development should be rural in character along its outer edge, and may present opportunities for improved access into the lower area of valley and improved interpretation of the Anglo-Saxon burial site.
Other relevant information Site boundary has been superseded by BNP3, submitted as part of the Neighbourhood Plan Call for Sites. Anglo-Saxon burial excavated in late 19th century in the northern part of the No traces of the archaeological excavation remain.	
Conclusions and Recommendations	Conclusions and recommendations for this site are provided in the assessment of BNP3.
Next steps	N/A

Site reference		Site Na	me		Broomfield SLAA reference(s) ³³
CFS219	Land North of Cricketers Close, Broomfield 26, 27				
CFS219 Land North of Cricketers Close, Broomfield					
Burlets Glose Burlets Glose Devetiling Chyron Gleen Ch	Herescenti	general documents of the second secon		Marin Control of the	300 m
Site Area (ha)	9.75				
Description	Agricultural la	and.			
Ownership / intentions for future use of the site	Unknown.				
Relevant Planning Policy	Metropolitan	Green Belt			ountryside Beyond the the Green Wedge
Planning Permissions / planning history	No recent or	relevant planning	history.		
		as within Green s well against sı		ailability and	d achievability criteria.
SLAA conclusions	Flood Risk Zo ground condi- within a Loca Defined Settle the site, a Gra archaeologica	one 2 (although a tion treatment is e I Wildlife Site buff ement Boundary. ade II listed buildi al site outside the	significant pexpected to lear zone, and There are song adjacent northern bo	eart is within floe required. The required of the required of the required of the required of the reastern of the eastern on dary.	
	Suitable	Av	ailable	· ·	Achievable

³³ See Figure 5.1

Landscape appraisal conclusions	Within Area B, considered unsuitable for residential or commercial development due to the risk of undermining the unspoilt rural character and historical association of Broomfield with the Chelmer Valley.	
Other relevant information	Significant overlap with CFS53 and CFS62. The site is partly within a Critical Drainage Area identified by Essex County Council.	
	The site is considered partly suitable for allocation in the Neighbourhood Plan.	
	The site is adjacent to the Defined Settlement Boundary and within the Green Wedge. While the Green Wedge designation does not preclude all development, it does limit the type of development which is acceptable, and any allocation should reflect the criteria set out in Policy CO3 of the emerging Local Plan.	
Conclusions and Recommendations	It is likely that any development which extends eastwards of the existing development to the south would conflict with the purposes of the Green Wedge designation since it would decrease the separation between Broomfield and the new extension to Chelmsford east of the A130 (Essex Regiment Way). The eastern edge of the site where it borders the River Chelmer is also potentially unsuitable due to the risks of surface water and fluvial flooding. The western edge of the site is in a Critical Drainage Area, indicating a higher risk of surface water flooding, and mitigation is likely to be required.	
	While there may be potential for limited development within the two fields on the western edge of the site, subject to establishing suitable access and the provision of appropriate screening to reduce visual impact from across the Chelmer valley, this would need to be considered in light of the conclusions of the Landscape Appraisal, which suggests that development at this location is unsuitable.	
	Consider whether partial allocation of the site would be acceptable despite the potential conflict with the conclusions of the Landscape Appraisal.	
Next steps	Verify land ownership, as this site has also been promoted as CFS53 and CFS62 with slightly different boundaries.	
	Engage with the landowner to determine whether the site is still available, and if they would be willing to accept development of a smaller part of the site than that promoted via the Local Plan Call for Sites for the uses set out in Policy CO3 of the emerging Local Plan.	

Site reference	Site Name	Broomfield SLAA reference(s) ³⁴	
CFS277	187 Main Road, Broomfield	23	
CFS277 187 Main Road, Broomfield Google Earth	Biogs Redes R	free Rd.	
Site Area (ha)	1.52	100 m	
Description	Greenfield site, with car parking in northeast corner of sit	te.	
Ownership / intentions for future use of the site	Unknown, although site BNP2 which includes this site, is home and residential use.		
Relevant Planning Policy	Adopted Policy DC2 – Managing Development in the Co Metropolitan Green Belt Emerging Policy S2 – Securing Sustainable Developmer Emerging Policy CO4 – New Buildings and Structures in	nt	
Planning Permissions / planning history	No recent or relevant planning history.		
SLAA conclusions	Site performs well against suitability, availability and The SLAA identifies several suitability constraints. Grour expected to be required on majority of site, and there are The site's southern boundary is adjacent to open space	nd condition treatment is a several TPOs on site. (allotments), while the	

northern boundary is adjacent to the Grade II listed Broomfield Place. Available

development or redevelopment of existing farm complexes.

Within Area E, which has limited capacity for development beyond low level

conclusions

Prepared for: Broomfield Parish Council

Other relevant information

Landscape appraisal

Suitable

Forms part of site BNP2

Achievable

³⁴ See Figure 5.1

Recommendations	This site has been included as part of a larger site which came forward through the Neighbourhood Plan Call for Sites (site ref: BNP2). Overall conclusions and recommendations for this parcel are contained within the assessment of BNP2.
Next steps	N/A

Site reference	Site Name	Broomfield SLAA reference(s) ³⁵
15SLAA13	Land Opposite 19 to 23 Church Green, Broomfield	9
15SLAA13 Land Opposite 19 to 23 Church Green, Broomfield Google Earth 2013 Congle Site Area (ha)	3.89	Broos New-Rd
Description	Greenfield site, currently used for informal grazing.	
Ownership / intentions for future use of the site	Entire site is not within control of land promoter. Propose	d future use unknown.
Relevant Planning Policy	Adopted Policy DC2 – Managing Development in the Cou Metropolitan Green Belt Emerging Policy S2 – Securing Sustainable Developmen Emerging Policy CO4 – New Buildings and Structures in	t
Planning Permissions / planning history	No recent or relevant planning history.	
SLAA conclusions	Sites faces some suitability and availability constrain against achievability criteria. Adjacent to a Defined Settlement Boundary. Grade II listed Broomfield Hall adjacent to north, and GraChurch adjacent to north east. Adjacent to Broomfield Conservation Area. Archaeological site adjacent to north east. Several TPOs within and adjacent to site. Suitable Available A	·
Landagana annraisal		
Landscape appraisal conclusions	Within Area F, which is not considered suitable for reside development. The appraisal identifies key views across the suitable for reside development.	

³⁵ See Figure 5.1

	Hall and St Mary's Church, and suggests the site (formed of two fields known as Broom Pightle and Night Pasture) should be considered for designation as Open Green Space due to its historical importance and association with the Conservation Area.
Other relevant information	The site is wholly within a Critical Drainage Area identified by Essex County Council.
	The site is not considered suitable for allocation in the Neighbourhood Plan.
Conclusions and Recommendations	The landscape sensitivities of the site, particularly the views across the site from its southern edge towards the listed buildings within the Conservation Area, mean that it is considered unsuitable for residential allocation. The site serves the community as a valued green space with a Public Right of Way which is used for dog walking and to access the public footpaths which extend into the open countryside to the west of Broomfield.
	The site is entirely within a Critical Drainage Area, indicating a higher risk of surface water flooding. Mitigation is likely to be required for any development on this site.
	It is potentially suitable for designation as Local Green Space in the Neighbourhood Plan.
Next steps	If the site is considered for Local Green Space designation, prepare supporting evidence to demonstrate its value to the community.

Site reference	Site Name	Broomfield SLAA reference(s) ³⁶
15SLAA47	Sports Centre, Partridge Green, Broomfield	1
15SLAA47 Sports Centre, Partridge Green, Broomfield Google Earth 0 2018 Google	Woodherseren.	N 400 m
Site Area (ha)	12.7	
Description	Playing fields.	
Ownership / intentions for future use of the site	Unknown	
Relevant Planning Policy	Adopted Policy DC2 – Managing Development in the Cou Metropolitan Green Belt Emerging Policy S2 – Securing Sustainable Developmen Emerging Policy CO4 – New Buildings and Structures in	ıt
Planning Permissions / planning history	No recent or relevant planning history.	
SLAA conclusions	Site performs well against suitability and achievabilit some availability constraints. Wholly or partially within a Mineral Safeguarding Area. Existing use needs to vacate and alternative location for be found. Suitable Available A	
Landscape appraisal conclusions	Within Area G, which is considered to be highly sensitive rural characteristics and elevation, and unsuitable for residevelopment.	
Other relevant information	Forms part of CFS181	

³⁶ See Figure 5.1

	The site is not considered suitable for allocation in the Neighbourhood Plan.
Conclusions and Recommendations	Although the site is adjacent to Strategic Growth Site 6 in the Local Plan, it is considered unsuitable for allocation in the neighbourhood plan due to the potential impact of development on landscape which is identified as highly sensitive to change. It is in an unsustainable location away from local services, and the existing access road is insufficient to support large-scale development. The site also performs a valuable function as playing fields, and it is unclear whether any alternative location has been identified for this use to continue.
Next steps	N/A

Site reference	Site Name	Broomfield SLAA reference(s) ³⁷
18SLAA07	Footpath Rear of Quilp Drive	18, 40
18SLAA07 Footpath Rear of Quilp Drive Google Earth EXBURGAGE	Contraction of the second of t	Cost No Cost N
Site Area (ha)	5.64	
Description	Agricultural land.	
Ownership / intentions for future use of the site	Unknown, although BNP5, which includes most of the sirresidential development.	te, is being promoted for
Relevant Planning Policy	Adopted Policy DC2 – Managing Development in the Co Metropolitan Green Belt Emerging Policy S2 – Securing Sustainable Developmen Emerging Policy CO4 – New Buildings and Structures in	nt
Planning Permissions / planning history	No recent or relevant planning history.	
SLAA conclusions		ljacent to site.
Landscape appraisal conclusions	Within Area D, which has some capacity for residential dwith Chelmsford. New development in this area should a of separation between Broomfield and Chelmsford and swillage green character of Scot's Green.	void reducing the sense

³⁷ See Figure 5.1

Other relevant information	Forms part of site BNP5. The site is wholly within a Critical Drainage Area identified by Essex County Council.
Conclusions and Recommendations	Conclusions and recommendations are provided as part of the assessment of BNP5.
Next steps	N/A

Site reference	Site Name	Broomfield SLAA reference(s) ³⁸
18SLAA08	Land North of Oat Leys	39
18SLAA08 Land North of Oat Leys Google Earth a stiff carege		N 100 m
Site Area (ha)	1.91	
Description	Agricultural land.	
Ownership / intentions for future use of the site	Unknown.	
Relevant Planning Policy	Adopted Policy DC2 – Managing Development in the C Metropolitan Green Belt Emerging Policy S2 – Securing Sustainable Development Emerging Policy CO4 – New Buildings and Structures	ent
Planning Permissions / planning history	No recent or relevant planning history.	
	Site performs well against suitability, availability ar	nd achievability criteria.
SLAA conclusions	Ground condition treatment expected to be required on Wholly or partially within Mineral Safeguarding Area. Adjacent to Chelmsford urban area.	n part of site.
	Suitable Available A	Achievable
Landscape appraisal conclusions	Within Area E, which has limited capacity for developm development or redevelopment of existing farm complete.	
Other relevant information	The site is partly within a Critical Drainage Area identified by Essex County Council.	

³⁸ See Figure 5.1

	The site is considered unsuitable for allocation in the Neighbourhood Plan.
Conclusions and Recommendations	Although the site is adjacent to the Chelmsford urban area, development at this location would represent encroachment into open countryside within landscape which has been identified as being sensitive to change and unsuitable for large-scale development. It would reduce the sense of separation between Chelmsford and Broomfield, and may have adverse impacts on the character of Scot's Green, immediately to the west.
	The site is partly within a Critical Drainage Area which covers the built-up area immediately to the south and extends into open countryside, indicating a higher risk of surface water flooding. Mitigation is likely to be required for any development on this site.
Next steps	N/A

Site reference	Site Name	Broomfield SLAA reference(s) ³⁹
18SLAA11	Land South West of Broomfield Place, Main Road	22, 38
18SLAA11 Land South West of Broomfield Place, Main Road Elm-Gloss Google Earth		Reselant Post
Site Area (ha)	19.5	
Description Constitute (intentions for	Agricultural land.	
Ownership / intentions for future use of the site	Unknown	
Relevant Planning Policy	Adopted Policy DC2 – Managing Development in the the Metropolitan Green Belt Emerging Policy S2 – Securing Sustainable Develop Emerging Policy CO4 – New Buildings and Structure	ment es in the Rural Area
Planning Permissions / planning history	No recent or relevant planning applications. The nort site formed part of Site Allocation 2 in the NCAAP (so of this report), but this allocation has been withdrawn	ee paragraph 4.29, p.12
SLAA conclusions	Site performs well against suitability, availability criteria. Ground condition treatment expected to be required Wholly or partially within Mineral Safeguarding Area. Adjacent to Chelmsford urban area. Suitable Available	on part of site.
Landscape appraisal conclusions	Within Area E, which has limited capacity for develop development or redevelopment of existing farm comp	oment beyond low level
Other relevant information	The site is partly within a Critical Drainage Area iden Council.	tified by Essex County

³⁹ See Figure 5.1

	The site is considered partly suitable for allocation in the Neighbourhood Plan.
	A small part of the southern edge of the site is within a Critical Drainage Area, indicating a higher risk of surface water flooding. Mitigation is likely to be required for any development on this part of the site.
Conclusions and Recommendations	The majority of the site consists of open countryside which plays a valuable role in reinforcing the visual separation between Chelmsford and Broomfield. It also sits within landscape that has been identified as having little capacity for development. It is therefore considered to be largely unsuitable for allocation.
	However, the narrow field immediately south of the allotments may be suitable for allocation. It is bordered to the east by existing residential development, which reduces the contribution of this field to any visual separation between the two settlements from the B1008. There is the potential for sensitive development of the site to create an outward-facing defined edge to Broomfield which reinforces the perceived gap between the urban area and the village.
Next stope	Consider whether partial allocation of the site would be acceptable despite the potential conflict with the conclusions of the Landscape Appraisal.
Next steps	Engage with the landowner to determine whether the land is available for partial allocation in line with the recommendation above.

Site reference	Site Name	Broomfield SLAA reference(s) ⁴⁰
18SLAA14	Land North of The Larthings	16
18SLAA14 Land North of The Larthings Google Earth	nrotivos	A N
Site Area (ha)	10.92 (of which 4.25ha in Broomfield Parish)	
Description	Agricultural land.	
Ownership / intentions for future use of the site	Unknown	
Relevant Planning Policy	Adopted Policy DC2 – Managing Development in the C Metropolitan Green Belt Emerging Policy S2 – Securing Sustainable Developm Emerging Policy CO4 – New Buildings and Structures	ent
Planning Permissions / planning history	No recent or relevant planning history.	
SLAA conclusions	Site faces some suitability constraints but performs well against availability and achievability criteria. Wholly or partially within Mineral Safeguarding Area. Adjacent to Chelmsford urban area. Grade II* listed Chobbings Farm and Grade II listed Chobbings Barn and Granary to west of site (within Chignal Parish). TPO adjacent to southern boundary. Suitable Available Achievable	
Landscape appraisal	Within Area E, which has limited capacity for developm	
conclusions	development or redevelopment of existing farm comple	

⁴⁰ See Figure 5.1

Other relevant information	The site is partly with a Critical Drainage Area identified by Essex County Council.
Conclusions and Recommendations	The site is considered unsuitable for allocation in the Neighbourhood Plan. The majority of the site is outside the Neighbourhood Plan area and is therefore beyond the scope of the plan. The eastern part of the site, which is within the plan area, is in a landscape which is considered to have little capacity for development, and although it will be adjacent to the built-up area once the development immediately to the south is complete, any development at this location would result in a significant incursion into open countryside, away from local services and on a narrow road which is potentially unsuitable as an access route. There is also a risk that any development would have an adverse impact on the setting of the Grade II listed Priors, east of Hollow Lane, which currently sits in an open landscape and may become more enclosed if the site is developed. A small part of the site, along the eastern edge, is within a Critical Drainage Area, indicating a higher risk of surface water flooding. Mitigation is likely to be required for any development on this part of the site.
Next steps	N/A

Site reference	Site Name Broomfield SLAA reference(s) ⁴¹	
BNP1	Land at Brooklands 29, 30, 31, 32, 33, 34	
BNP1 Land at Brooklands Google Earth 2018 Google Site Area (ha)	and the second s	
Site Area (ha)	5.93	
Description Ownership / intentions for future use of the site	Residential, offices and greenfield (gardens/pasture). Residential, commercial and community use.	
Relevant Planning Policy	Adopted Policy DC2 – Managing Development in the Cou Metropolitan Green Belt Emerging Policy CO3 – New Buildings and Structures in	
Planning Permissions / planning history	19/00770/LBC – Pending consideration for alterations, exuse of four outbuildings to B1 (office use). Application cor CFS153.	
SLAA conclusions	N/A	
Landscape appraisal conclusions	Within Area B, considered unsuitable for residential or commercial development due to the risk of undermining the unspoilt rural character and historical association of Broomfield with the Chelmer Valley.	
Other relevant information	Includes sites CFS153, CFS154 and BNP7.	
Conclusions and Recommendations	The site is considered partly suitable for allocation in Plan. The site is adjacent to the Defined Settlement Boundary a Wedge. While the Green Wedge designation does not provit does limit the type of development which is acceptable, should reflect the criteria set out in Policy CO3 of the emergence.	and within the Green eclude all development, and any allocation

⁴¹ See Figure 5.1

Any decision to allocate the site for development in the Neighbourhood Plan would need to be taken in light of the conclusions of the Landscape Appraisal, which suggests that development at this location is unsuitable. There is existing screening provided by mature trees along the site boundary, which reduce the site's visibility from across the Chelmer valley and from the adjacent sports fields and Public Right of Way. To limit the visual impact of development, it may be more appropriate to only allocate the more enclosed parts of the site, including the area immediately to the east of Broomfield Library (which corresponds with CFS154 and BNP7). Consideration should also be given to the outcome of the planning application covering CFS153. Allocations should also take into account the setting of the Grade II listed Brooklands, in the centre of the site, and policies should be designed to mitigate any adverse impact. Consider whether whole or partial allocation of the site would be acceptable despite the potential conflict with the conclusions of the Landscape Appraisal. Engage with the landowner to obtain further details on the proposed community use for Brooklands and how impact on the listed building of development of the wider site will be minimised.

Next steps

Await outcome of planning application 19/00770/LBC and, if approved, determine whether this part of the site should be removed from any allocation.

Site reference	Site Name Broomfield SLAA reference(s) ⁴²		
BNP2	Land adjacent to Broomfield Place 23		
BNP2 Land adjacent to Broomfield Place Google Earth G2018 Google	3100	effice Fg.	
Site Area (ha)	2.57		
Description	Residential, car park and pasture		
Ownership / intentions for future use of the site	Publicly-owned land, promoted by Essex County Council for retirement and active elderly living, care home, residential, and ancillary community uses. 60-80 dwellings proposed.		
Relevant Planning Policy	Adopted Policy DC2 – Managing Development in the Countryside Beyond the Metropolitan Green Belt Emerging Policy S2 – Securing Sustainable Development Emerging Policy CO4 – New Buildings and Structures in the Rural Area		
Planning Permissions / planning history	11/01409/FUL and 11/01409/OUT – full application for 223 dwellings (including 79 affordable homes) and outline application for primary school and public open space. Applications are still pending consideration.		
SLAA conclusions	N/A		
Landscape appraisal conclusions	Within Area E, which has limited capacity for development development or redevelopment of existing farm complexes		
Other relevant information	Includes all of site CFS277. Previously allocated in the NCAAP as part of a larger site for residential and educational development, although the Broomfield settlement boundary has been redrawn in the emerging Local Plan and no longer includes the site.		
Conclusions and Recommendations	The site is considered partly suitable for allocation in Plan.	the Neighourhood	

⁴² See Figure 5.1

	The site is within landscape which has limited development capacity, and it is considered that the woodland and gardens of Broomfield Place and the field north of the allotments are unsuitable for allocation in the plan due to the potential adverse impacts on the landscape. This area may be appropriate for designation as Local Green Space and could provide a connection to the cycle route which is proposed along the western edge of the site. There is potential for limited development on the car park behind Broomfield Lodge on the eastern edge of the site, approximately following the line of the existing housing and gardens along the B1008. Any development of this part of the site should be designed to minimise any impact on the setting of the Grade II
	listed Broomfield Place.
	Ascertain the status of the two planning applications for the site, which appear to be undetermined despite having been submitted in 2011.
Next steps	Engage with the landowner to determine whether they would be support partial allocation of the site for residential development and designation of the remainder as Local Green Space.

Site reference	Site Name Broomfield SLAA reference(s) ⁴³	
BNP3	Saxon Way	35
BNP3 Saxon Way Shall Sh	Poste Mice and Poste	A N
Site Area (ha) Description	6.15	
· · · · · · · · · · · · · · · · · · ·	Agricultural buildings and farmland.	
Ownership / intentions for future use of the site	Residential (80 dwellings) and open space.	
Relevant Planning Policy	Adopted Policy DC2 – Managing Development in the Co Metropolitan Green Belt Emerging Policy CO3 – New Buildings and Structures in	
Planning Permissions / planning history	No recent or relevant planning history.	
SLAA conclusions	N/A	
Landscape appraisal conclusions	Within Area C, which plays an important role in the setting reinforcing separation from Chelmsford. Opportunity for context extension to the built-up area due to the presence of a separation of Roselawn Farm, as long as new development displayed in the context of the present opportunities for improved accessivalley.	carefully designed mall knoll of higher land oes not extend onto this acter along its outer
Other relevant information	Site includes the majority of CFS212, with the addition of The farm is also included within the boundary of site BNF	
Conclusions and Recommendations	The site is considered potentially suitable for allocat Neighbourhood Plan.	ion in the

⁴³ See Figure 5.1

Roselawn Farm, in the north of the site, is within the Chelmsford urban area, as amended in the emerging Local Plan, indicating that the farm may be redeveloped, providing a more urban character to this part of the Chelmer Valley and to the northern edge of the site. The landscape appraisal also suggests that small-scale development at this location may be acceptable, and the proposal to retain the small knoll south of Roselawn Farm as open space would reduce the visibility of development from locations across the Chelmer Valley.

While the site is potentially suitable for allocation on its own, the land immediately to the south was also promoted through the SHLAA (site CFS211). These two sites in combination could form a more coherent extension to the urban area.

The site is entirely within the Green Wedge, and while this designation does not preclude all development, it does limit the type of development which is acceptable. Any allocation should reflect the criteria set out in Policy CO3 of the emerging Local Plan, and it is recommended that the guidance set out in the Landscape Appraisal is incorporated into the Neighbourhood Plan policy should the site be allocated.

Consider whether allocation of this site would be acceptable in light of the conclusions of the Landscape Appraisal.

Engage with CCC to determine whether allocation would be supported under Policy CO3 of the emerging Local Plan, and with the landowner to determine whether they would be willing to develop the site in line with the requirements of the policy.

Next steps

Explore opportunities for the joint allocation of this site and BNP4 to increase open space provision and access to the lower Chelmer Valley.

Engage with the promoters of this site and CFS211 to determine whether opportunities exist to provide a north-south cycle route running across both sites, and to explore the possibility of creating a single allocation covering both landholdings.

Site reference	Site Name Broomfield SLAA reference(s) ⁴⁴	
BNP4	Land at Roselawn Farm -	
BNP4. Land at Roselawn Farm Postroifice Roselawn Field Roselawn Fi	According to the second	
Site Area (ha)	19.9	
Description	Agricultural land	
Ownership / intentions for future use of the site	Residential and/or business uses with scope to include o habitat.	pen space and wildlife
Relevant Planning Policy	Adopted Policy DC2 – Managing Development in the Countryside Beyond the Metropolitan Green Belt Emerging Policy CO3 – New Buildings and Structures in the Green Wedge	
Planning Permissions / planning history	No recent or relevant planning history.	
SLAA conclusions	N/A	
Landscape appraisal conclusions	Within Area C, which plays an important role in the setting of Broomfield and in reinforcing separation from Chelmsford. Opportunity for carefully designed extension to the built-up area due to the presence of higher land south of Roselawn Farm, as long as new development does not extend onto this higher ground. New development should be rural in character along its outer edge and may present opportunities for improved access into the lower area of valley.	
Other relevant information	Roselawn Farm is also included in the boundary of site BNP3	
Conclusions and Recommendations	The site is considered partly suitable for allocation in the Neighbourhood Plan. Roselawn Farm, in the northwest of the site, is within the Chelmsford urban area, as amended in the emerging Local Plan, indicating that the farm may be	

⁴⁴ See Figure 5.1

redeveloped, providing a more urban character to this part of the Chelmer Valley and to the northern edge of the site. The landscape appraisal also suggests that small-scale development at this location may be acceptable. While the farm complex may be suitable for allocation, the remainder of the site is highly visible from various locations across the Chelmer Valley, and development of the greenfield land would significantly reduce the separation between the built-up areas east and west of the river, which goes against the purposes of the Green Wedge set out in the emerging Local Plan. In addition. much of the eastern part of the site is within Flood Risk Zones 2 and 3, and at medium-high risk of surface water flooding, and is considered unsuitable for residential development. It is recommended that any allocation at Roselawn Farm is based on the boundaries of site BNP3 rather than those of BNP4, since BNP3 has a clearer relationship to the existing built-up area and has greater potential for a defensible boundary to be created. Engage with the landowner/site promoter to ascertain whether they would be willing to include the site in a single allocation with BNP3, with residential development being limited to the boundary of BNP3 and with this site acting as additional open space and wildlife habitat. Next steps Engage with CCC to determine whether allocation of the two sites in combination would be supported under Policy CO3 of the emerging Local Plan.

Site reference	Site Name Broomfield SLAA reference(s) ⁴⁵	
BNP5	Land at Patching Hall Lane	17, 18
BNP5 Land at Patching Hall Lane Google Earth Site Area (ha)	8.46	Noods all real Noods
Description	Agricultural land.	
Ownership / intentions for		
future use of the site	Residential, with open space	
Relevant Planning Policy	Adopted Policy DC2 – Managing Development in the Co Metropolitan Green Belt Emerging Policy S2 – Securing Sustainable Developmen Emerging Policy CO4 – New Buildings and Structures in	nt
Planning Permissions / planning history	No recent or relevant planning history.	
SLAA conclusions	N/A	
Landscape appraisal conclusions	Within Area D, which has some capacity for residential of with Chelmsford. New development in this area should a of separation between Broomfield and Chelmsford and sullage green character of Scot's Green.	void reducing the sense
Other relevant information	Includes most of 18SLAA07 Most of the site is within a Critical Drainage Area identification. Council. The site promoter has confirmed that land immediately to same field is in the same ownership.	•
Conclusions and Recommendations	This site is considered suitable for allocation in the l	Neighbourhood Plan.

⁴⁵ See Figure 5.1

The site lies between the new development at Oat Leys (to the east) and a site currently being developed north of Copperfield Road (to the west). Once the Copperfield Road scheme is complete, this site will be bordered on three sides by residential development, reducing its current openness. It is potentially suitable for allocation, with development forming a new defined edge to the Chelmsford urban area.

The majority of the site is within a Critical Drainage Area, indicating a higher risk of surface water flooding. Mitigation is likely to be required for any development on this site.

It is recommended that any allocation of this site is accompanied by policies which address the need for a strategic gap between development at this location and the existing houses at Scot's Green. Care should also be taken to ensure that development reinforces the open setting of the Grade II listed Priors to the northwest and that adverse impacts on the Grade II listed building at 141-145 Patching Hall Lane to the southeast are also minimised.

Engage with the landowner and CCC to develop detailed policies to shape

Next steps

Engage with the landowner and CCC to develop detailed policies to shape development on the site and to ensure that it is accessible from and well-connected to the surrounding area, including by sustainable modes of transport.

Site reference	Site Name Broomfield SLAA reference(s) ⁴⁶	
BNP6	Land West of Broomfield	
BNP6 Land West of Broomfield, Church Green Google Earth	Land West of Broomfield Broomfield Broomfield Ago m	
Site Area (ha)	13.6	
Description	Agricultural land	
Ownership / intentions for future use of the site	Housing and community uses	
Relevant Planning Policy	Adopted Policy DC2 – Managing Development in the Countryside Beyond the Metropolitan Green Belt Emerging Policy CO4 – New Buildings and Structures in the Rural Area	
Planning Permissions / planning history	No recent or relevant planning history	
SLAA conclusions	N/A	
Landscape appraisal conclusions	Within Area F, which is not considered suitable for residential or commercial development. The land forms an important part of the setting of Broomfield and the Conservation Area in particular, as well as offering views to the west and access to the open countryside.	
Other relevant information	Forms part of larger site CFS181. The exact boundary has not been provided, but the shaded area shown in the site plan is believed to be the approximate extent of the site. The site is within a Critical Drainage Area identified by Essex County Council.	
Conclusions and Recommendations	Conclusions and recommendations are provided as part of the assessment of CFS181	
Next steps	N/A	

⁴⁶ See Figure 5.1

Site reference	Site Name Broomfield SLAA reference(s) ⁴⁷			
BNP7	Land East of Broomfield Library, 180 Main Road 30,32,33			
BNP7 Land East of Broomfield Library, 180 Main Road	BIOG			
Google Earth 2018 Google Site Area (ha)	0.52	100 m		
Description	Greenfield site – parkland associated with Brooklands He	ouse.		
Ownership / intentions for future use of the site	Residential, potentially to deliver housing for older people	e.		
Relevant Planning Policy	Adopted Policy DC2 – Managing Development in the Countryside Beyond the Metropolitan Green Belt Emerging Policy CO3 – New Buildings and Structures in the Green Wedge			
Planning Permissions / planning history	No recent or relevant planning history.			
SLAA conclusions	Discounted as within Green Wedge. Site faces some suitability constraints but performs well against availabili and achievability criteria. Outside Defined settlement boundary or urban area.			
Grade II listed Brooklands House to the north of site. TPO within and adjacent to site.				
	Suitable Available A	Achievable		
Landscape appraisal conclusions	Within Area B, considered unsuitable for residential or codue to the risk of undermining the unspoilt rural characte association of Broomfield with the Chelmer Valley.			
Other relevant information	Forms part of site BNP1. Site was previously submitted as SLAA site 17SLAA19.			

⁴⁷ See Figure 5.1

	Conclusions and recommendations are provided as part of the assessment of BNP1.
Next steps	N/A

Appendix B Detailed Site Assessments (Neighbourhood Plan Call for Sites)

Site Details

Topic	Details
Site Reference / Name	BNP1 / Land at Brooklands
Z	
Site Address / Location	Land at Brooklands, Broomfield
Gross Site Area (Hectares)	5.93
SHLAA/SHELAA Reference (if applicable)	Includes CFS153, CFS154 and 17SLAA19
SHLAA/SHELAA Conclusions (if applicable)	See assessments in Appendix A for conclusions on individual sites
Existing land use	Residential, commercial
Land use being considered, if known	Residential, commercial, community use
Development Capacity (Proposed by Landowner or SHLAA/HELAA)	None proposed
Site identification method / source	Neighbourhood Plan call for sites
Planning history (Live or previous planning applications/decisions)	19/00770/LBC – Pending consideration for alterations, extensions and change of use of four outbuildings to B1 (office use). Application corresponds to site CFS153.
Neighbouring uses	Residential, agricultural, library, playing fields.

Assessment of Suitability

Environmental Constraints

Indicator of Suitability	Assessment
Site is predominantly, or wholly, within or adjacent to the following statutory environmental designations: Yes / No / partly or adjacent Ancient Woodland Area of Outstanding Natural Beauty (AONB) Biosphere Reserve Local Nature Reserve (LNR) National Nature Reserve ((NNR) National Park Ramsar Site Site of Special Scientific Interest (SSSI)* Special Area of Conservation (SAC) Special Protection Area (SPA) Does the site fall within a SSSI Impact Risk Zone and would the proposed use/development trigger the requirement	No
site is predominantly, or wholly, within or adjacent to the following non statutory environmental designations: Yes / No / partly or adjacent / Unknown Green Infrastructure Corridor Local Wildlife Site (LWS) Public Open Space Site of Importance for Nature Conservation (SINC) Nature Improvement Area Regionally Important Geological Site Other	No
Site is predominantly, or wholly, within Flood Zones 2 or 3?	Low Risk. Entire site is within Flood Zone 1.

Flood Zone 1: Low Risk	
Flood Zone 2: Medium Risk	
Flood Zone 3 (less or more vulnerable site	
use): Medium Risk	
Flood Zone 3 (highly vulnerable site use):	
High Risk	
Site is at risk of surface water flooding?	
- Less than 15% of the site is	
affected by medium or high risk of	
surface water flooding – Low Risk	Low Risk
- >15% of the site is affected	
by medium or high risk of surface	
water flooding – <mark>Medium Risk</mark>	
Is the land classified as the best and most	
versatile agricultural land (Grades 1, 2 or	Hakaawa
<i>3a)</i>	Unknown
Yes / No / Unknown	
Site contains habitats with the potential to	
support priority species?	
Does the site contain local wildlife-rich	
habitats?	
Is the site part of:	
UK BAP Priority Habitat;	
a wider ecological network	
(including the hierarchy of	Yes - entire site is BAP Priority Habitat
international, national and locally	(woodpasture and parkland), potential
designated sites of importance for	habitat for lapwings, turtle doves, arable
biodiversity);	
wildlife corridors (and	and grassland assemblage farmland birds.
stepping stones that connect	
them); and/or	
an area identified by national and local partnerships for	
national and local partnerships for habitat management,	
enhancement, restoration or	
creation?	
Yes / No / Unknown	
Site is predominantly, or wholly, within or	
adjacent to an Air Quality Management	
Area (AQMA)	No
Yes / No / Unknown	

Physical Constraints

Indicator of Suitability	Assessment
Is the site:	
Flat or relatively flat	Gently sloping from west to east
Gently sloping or uneven	dentity sloping from west to east
Steeply sloping	
Is there existing vehicle access to the	
site, or potential to create suitable	Yes
access?	165
Yes/No/Unknown	
Is there existing pedestrian/cycle access	
to the site, or potential to create suitable	
access?	
Pedestrian?	Yes
Yes/No/Unknown	
Cycle?	
Yes/No/Unknown	
Are there any Public Rights of Way	No levit a DDaW www ivet avitaida tla
(PRoW) crossing the site?	No but a PRoW runs just outside the
Yes / No / Unknown	southern boundary of the site.
Are there any known Tree Preservation	Voc. multiple individual and groups TDOs
Orders on the site?	Yes - multiple individual and groups TPOs
Yes / No / Unknown	within site and along boundary.
Are there veteran/ancient or other	
significant trees within or adjacent to the	
site? Are they owned by third parties?	
Significant trees?	Significant trees within and adjacent.
Yes, within / Yes, adjacent / No / Unknown	Unknown if there are ancient/veteran trees.
Potentially veteran or ancient trees	Ownership of trees is unknown but
present?	assumed to be the same as the land.
Yes, within / Yes, adjacent / No / Unknown	
Owned by third parties?	
Yes / No / Unknown	
Is the site likely to be affected by ground	
contamination?	Unknown
Yes / No / Unknown	
Is there any utilities infrastructure	
crossing the site i.e. power lines/pipe	
lines, or is the site in close proximity to	Unknown – none visible.
hazardous installations?	
Yes / No / Unknown	

Indicator of Suitability	Assessment
Would development of the site result in a	
loss of social, amenity or community	No
value?	140
Yes / No / Unknown	

Accessibility

What is the distance to the following facilities	Distance (metres)	Comments
(measured from the edge of the site)?		
Town / local centre / shop	<400m	<400m
	400-1200m	
	>1200m	
Bus /Tram Stop	<400m	<400m
	400-800m	
	>800m	
Train station	<400m	>1200m
	400-1200m	
	>1200m	
Primary School	<400m	<400m
	400-1200m	
	>1200m	
Secondary School	<1600m	<1600m
	1600-3900m	
	>3900m	
Open Space / recreation	<400m	<400m
facilities	400-800m	
	>800m	
Cycle Route	<400m	>800m
	400-800m	
	>800m	

Landscape and Visual Constraints

Indicator of Suitability Assessment Is the site low, medium or high sensitivity Medium sensitivity. The site is entirely in terms of landscape? within landscape that is identified as have little to no capacity to accommodate 1. Low sensitivity: the site has few or no change, since it forms part of the setting of valued features, and/or valued features Broomfield when viewed from the east that are less susceptible to development and can accommodate change. across the Chelmer Valley. The eastern part 2. Medium sensitivity: the site has many of the site is quite exposed and valued features, and/or valued features development is likely to be visible from the that are susceptible to development but wider landscape, but the western half of the could potentially accommodate some site is more enclosed and screened by change with appropriate mitigation. existing mature planting and, with 3. High sensitivity: the site has highly appropriate mitigation, may be able to valued features, and/or valued features that are highly susceptible to accommodate change. development. The site can accommodate minimal change. Is the site low, medium or high sensitivity in terms of visual amenity? Medium sensitivity. There is some 4. Low sensitivity: the site is visually intervisibility with the wider landscape, enclosed and has low intervisibility with particularly from the eastern half of the site the surrounding landscape, and/or it would not adversely impact any identified which consists of the gardens of views. Brooklands House and the grazing land 5. Medium sensitivity: the site is beyond. The outbuildings to the north and somewhat enclosed and has some the garden/orchard immediately east of intervisibility with the surrounding Broomfield Library are more enclosed and landscape, and/or it may adversely far less visible from the surrounding impact any identified views. landscape. 6. High sensitivity: the site is visually open and has high intervisibility with the surrounding landscape, and/or it would adversely impact any recognised views.

Heritage Constraints

Indicator of Suitability	Assessment
Would the development of the site cause harm to a designated heritage asset or its setting? Directly impact and/or mitigation not possible Some impact, and/or mitigation possible Limited or no impact or no requirement for mitigation	Some impact, and/or mitigation possible. The site includes the Grade II listed Brooklands. Indicative proposals suggest the building would be retained for possible community use.
Would the development of the site cause harm to a non-designated heritage asset or its setting? Directly impact and/or mitigation not possible Some impact, and/or mitigation possible Limited or no impact or no requirement for mitigation	No

Planning Policy Constraints

Indicator of Suitability	Assessment
Is the site in the Green Belt?	No
Yes / No / Unknown	
Is the site allocated for a particular use	
(e.g. housing / employment) or	
designated as open space in the	No
adopted and / or emerging Local Plan?	
Yes / No / Unknown	
Are there any other relevant planning policies relating to the site?	Emerging Policy CO3 – New Buildings and Structures Within the Green Wedge.
Is the site:	
Greenfield	A mix of greenfield and previously developed
A mix of greenfield and previously	land
developed land	lanu
Previously developed land?	

Indicator of Suitability	Assessment
Is the site within, adjacent to or outside the existing built up area? Within the existing built up area (infill)? Adjacent to and connected to the existing built up area? Outside and not connected to the existing built up area?	Adjacent to and connected to the existing built up area.
Is the site within, adjacent to or outside the existing settlement boundary (if one exists)? Within the existing settlement boundary? Adjacent to and connected to the existing settlement boundary? Outside and not connected to the existing settlement boundary?	Adjacent and connected to the existing settlement boundary.
Would development of the site result in neighbouring settlements merging into one another? Yes / No / Unknown	No
Is the size of the site large enough to significantly change the size and character of the existing settlement? Yes / No / Unknown	No

Assessment of Availability

Indicator of Availability	Assessment
Is the site available for development? Yes / No / Unknown.	Yes The site is promoted by the landowner during the Parish Council's Call for Sites.
Are there any known legal or ownership problems such as unresolved multiple ownerships, ransom strips, tenancies, or operational requirements of landowners? Yes / No / Unknown.	No. The site is promoted by a single landowner.
Is there a known time frame for availability? Available now / 0-5 years / 6-10 years / 11-15 years.	Available now.

Viability

Indicators of Viability	Assessment
Is the site subject to any abnormal costs that could affect viability, such as demolition, land remediation or relocating utilities? Yes / No / Unknown. What evidence is available to support this judgement?	Unknown

Conclusions

Conclusions	Assessment
What is the expected development capacity of the site?	The physical capacity of the site is approximately 177 homes, but it is unlikely the site could deliver at this level due to the presence of the Grade II listed building and the landscape sensitivities.
 What is the likely timeframe for development? (0-5/6-10/11-15/15+ years) 	Unknown
Other key information	
 Overall rating (Red/Amber/Green) The site is suitable and available 	
 The site is potentially suitable, and available. The site is not currently suitable, and available. Are there any known viability issues? Yes / No 	The site is potentially suitable, and available

Conclusions	Assessment
• Summary of justification for rating	 The site is available; The site is adjacent to the built-up area of Broomfield and is comprised of greenfield and previously developed land with medium landscape and visual amenity sensitivities. Small-scale development of the site has the potential to deliver additional housing which is well-connected to the rest of the village, as well as potential additional employment floorspace and community uses; It has existing access to the main road through the village, and is well located for local facilities, services, and public transport connections; The eastern half of the site is more visible from the surrounding landscape, and development on this area should be avoided, therefore reducing the developable area. Residential development would need to be located away from this part of the site; The site is entirely within the Green Wedge designated in the emerging Local Plan, which limits the scale and type of development which is likely to be supported at this location. Any proposals for development should be prepared with due consideration to these policy constraints.

Site Details

Topic	Details
Site Reference / Name	BNP2 / Land south of Broomfield Place
Site Address / Location	Land to the south and rear of Broomfield Place, Main Road, Broomfield
Gross Site Area (Hectares)	2.57
SHLAA/SHELAA Reference (if applicable)	Includes CFS277
SHLAA/SHELAA Conclusions (if applicable)	See assessments in Appendix A for conclusions on individual sites
Existing land use	Residential, car park and pasture
Land use being considered, if known	Retirement and active elderly living, care home, residential, ancillary community uses
Development Capacity (Proposed by Landowner or SHLAA/HELAA)	60-80 units
Site identification method / source	NP Call for Sites
Planning history (Live or previous planning applications/decisions)	11/01409/FUL and 11/01409/OUT – full application for 223 dwellings (including 79 affordable homes) and outline application for primary school and public open space. Applications are still pending consideration.
Neighbouring uses	Residential, care home, playing fields, allotments, agricultural.

Assessment of Suitability

Environmental Constraints

Indicator of Suitability	Assessment
Site is predominantly, or wholly, within or adjacent to the following statutory environmental designations: Yes / No / partly or adjacent Ancient Woodland Area of Outstanding Natural Beauty (AONB) Biosphere Reserve Local Nature Reserve (LNR) National Nature Reserve (NNR) National Park Ramsar Site Site of Special Scientific Interest (SSSI)* Special Area of Conservation (SAC) Special Protection Area (SPA) Does the site fall within a SSSI Impact Risk Zone and would the proposed use/development trigger the requirement to consult Natural England?	No
Site is predominantly, or wholly, within or adjacent to the following non statutory environmental designations: Yes / No / partly or adjacent / Unknown Green Infrastructure Corridor Local Wildlife Site (LWS) Public Open Space Site of Importance for Nature Conservation (SINC) Nature Improvement Area Regionally Important Geological Site Other	No
Site is predominantly, or wholly, within Flood Zones 2 or 3?	Low risk

Flood Zone 1: Low Risk	
Flood Zone 2: Medium Risk	
Flood Zone 3 (less or more vulnerable site	
use): Medium Risk	
Flood Zone 3 (highly vulnerable site use):	
High Risk	
Site is at risk of surface water flooding?	
- Less than 15% of the site is	
affected by medium or high risk of	
surface water flooding – Low Risk	Low risk
- >15% of the site is affected	
by medium or high risk of surface	
water flooding – <mark>Medium Risk</mark>	
Is the land classified as the best and most	
versatile agricultural land (Grades 1, 2 or	Unknown
<i>3a)</i>	OHRHOWH
Yes / No / Unknown	
Site contains habitats with the potential to	
support priority species?	
Does the site contain local wildlife-rich	
habitats?	
Is the site part of:	
 UK BAP Priority Habitat; 	
 a wider ecological network 	
(including the hierarchy of	
international, national and locally	Yes - potential habitat for lapwing, corn
designated sites of importance for	bunting, turtle dove, arable and grassland
biodiversity);	assemblage farmland birds.
 wildlife corridors (and stepping stones that connect 	
them); and/or	
• an area identified by	
national and local partnerships for	
habitat management,	
enhancement, restoration or	
creation?	
Yes / No / Unknown	
Site is predominantly, or wholly, within or	
adjacent to an Air Quality Management	No
Area (AQMA)	
Yes / No / Unknown	

Physical Constraints

Indicator of Suitability	Assessment
Is the site:	
Flat or relatively flat	
Gently sloping or uneven	Flat
Steeply sloping	
Is there existing vehicle access to the	
site, or potential to create suitable	Yes
access?	res
Yes/No/Unknown	
Is there existing pedestrian/cycle access	
to the site, or potential to create suitable	
access?	
Pedestrian?	Yes
Yes/No/Unknown	
Cycle?	
Yes/No/Unknown	
Are there any Public Rights of Way	
(PRoW) crossing the site?	No
Yes / No / Unknown	
Are there any known Tree Preservation	Voc Covered individual and group TDOs and
Orders on the site?	Yes. Several individual and group TPOs and
Yes / No / Unknown	woodlands along site boundary.
Are there veteran/ancient or other	
significant trees within or adjacent to the	
site? Are they owned by third parties?	
Significant trees?	Significant trees within and adjacent to site.
Yes, within / Yes, adjacent / No / Unknown	Unknown if there are ancient/veteran trees.
Potentially veteran or ancient trees	Ownership of trees is unknown but
present?	assumed to be the same as the land.
Yes, within / Yes, adjacent / No / Unknown	
Owned by third parties?	
Yes / No / Unknown	
Is the site likely to be affected by ground	
contamination?	Unknown
Yes / No / Unknown	
Is there any utilities infrastructure	
crossing the site i.e. power lines/pipe	
lines, or is the site in close proximity to	Unknown, but none visible.
hazardous installations?	
Yes / No / Unknown	

Indicator of Suitability	Assessment
	Unknown. Although there are no PRoWs
Would development of the site result in a	crossing the site, it is readily accessible
loss of social, amenity or community	from the surrounding area and there is
value?	evidence of unofficial footpaths leading
Yes / No / Unknown	into the site which suggest it may have
	recreational value.

Accessibility

What is the distance to the	Distance	Comments
following facilities	(metres)	
(measured from the edge		
of the site)?		
Town / local centre / shop	<400m	<400m
	400-1200m	
	>1200m	
Bus /Tram Stop	<400m	<400m
	400-800m	
	>800m	
Train station	<400m	>1200m
	400-1200m	
	>1200m	
Primary School	<400m	<400m
	400-1200m	
	>1200m	
Secondary School	<1600m	1600-3900m
	1600-3900m	
	>3900m	
Open Space / recreation	<400m	<400m
facilities	400-800m	
	>800m	
Cycle Route	<400m	>800m
	400-800m	
	>800m	

Landscape and Visual Constraints

Indicator of Suitability Assessment Is the site low, medium or high sensitivity in terms of landscape? Medium sensitivity. The site is on the eastern edge of landscape that has been 7. Low sensitivity: the site has few or no identified as having limited capacity to valued features, and/or valued features accommodate change, since it forms part that are less susceptible to development of the setting of Broomfield and contributes and can accommodate change. to the separation between the village and 8. Medium sensitivity: the site has many Chelmsford. The Landscape Appraisal valued features, and/or valued features identifies the potential for some small-scale that are susceptible to development but could potentially accommodate some development (low-rise/low density or single change with appropriate mitigation. building) on the site which respects and 9. High sensitivity: the site has highly conserves the parkland character and valued features, and/or valued features setting of Broomfield Place. that are highly susceptible to development. The site can accommodate minimal change. Is the site low, medium or high sensitivity in terms of visual amenity? Medium sensitivity. The western edge of 10. Low sensitivity: the site is visually the site is quite visible across open fields enclosed and has low intervisibility with from School Lane, and development has the surrounding landscape, and/or it would not adversely impact any identified the potential to create a more visible edge views. to the settlement in an area which is 11. Medium sensitivity: the site is generally screened from wider views. Lowsomewhat enclosed and has some level development of the eastern part of the intervisibility with the surrounding site is likely to be less intrusive, particularly landscape, and/or it may adversely if mitigation is provided in the form of impact any identified views. sensitive planting. 12. High sensitivity: the site is visually open and has high intervisibility with the surrounding landscape, and/or it would adversely impact any recognised views.

Heritage Constraints

Indicator of Suitability	Assessment
Would the development of the site cause	Some impact and/or mitigation possible.
harm to a designated heritage asset or its	Grade II listed Broomfield Place is
setting?	immediately adjacent to the site and
Directly impact and/or mitigation not	mitigation would be require to minimise
possible	impact on its setting, particularly since the
Some impact, and/or mitigation possible	site is comprised of the parkland which
Limited or no impact or no requirement	were historically part of the grounds of the
for mitigation	house.
Would the development of the site cause	
harm to a non-designated heritage asset	
or its setting?	
Directly impact and/or mitigation not	No
possible	
Some impact, and/or mitigation possible	
Limited or no impact or no requirement	
for mitigation	

Planning Policy Constraints

Indicator of Suitability	Assessment
Is the site in the Green Belt? Yes / No / Unknown	No
Is the site allocated for a particular use (e.g. housing / employment) or designated as open space in the adopted and / or emerging Local Plan? Yes / No / Unknown	No
Are there any other relevant planning policies relating to the site?	 Adopted Policy DC2 – Managing Development in the Countryside Beyond the Metropolitan Green Belt Emerging Policy CO4 – New Buildings and Structures in the Rural Area
Is the site: Greenfield A mix of greenfield and previously developed land Previously developed land?	A mix of greenfield and previously developed land. The majority of the site is greenfield, but a small portion along the eastern edge is previously developed, comprising an existing residential building (The Lodge) and car parking.

Indicator of Suitability	Assessment
Is the site within, adjacent to or outside the existing built up area? Within the existing built up area (infill)? Adjacent to and connected to the existing built up area? Outside and not connected to the existing built up area?	Adjacent to and connected to the existing built up area.
Is the site within, adjacent to or outside the existing settlement boundary (if one exists)? Within the existing settlement boundary? Adjacent to and connected to the existing settlement boundary? Outside and not connected to the existing settlement boundary?	Within the existing settlement boundary in the adopted Core Strategy Adjacent to and connected to the existing settlement boundary in the emerging Local Plan
Would development of the site result in neighbouring settlements merging into one another? Yes / No / Unknown	No
Is the size of the site large enough to significantly change the size and character of the existing settlement? Yes / No / Unknown	No

Assessment of Availability

Indicator of Availability	Assessment
Is the site available for development? Yes / No / Unknown.	Yes The site is promoted by the landowner during the Parish Council's Call for Sites.
Are there any known legal or ownership problems such as unresolved multiple ownerships, ransom strips, tenancies, or operational requirements of landowners? Yes / No / Unknown.	No. The site is promoted by a single landowner.
Is there a known time frame for availability? Available now / 0-5 years / 6-10 years / 11-15 years.	Available now.

Viability

Indicators of Viability	Assessment
Is the site subject to any abnormal costs that could affect viability, such as demolition, land remediation or relocating utilities? Yes / No / Unknown. What evidence is available to support this judgement?	Unknown

Conclusions

• Conclusions	Assessment
What is the expected development capacity of the site?	Landowner estimate: 60-80 homes
 What is the likely timeframe for development? (0-5/6-10/11-15/15+ years) 	• Unknown
Other key information	The site forms part of a larger site which was allocated in the North Chelmsford Area Action Plan for residential and educational use. This allocation does not appear in the emerging Local Plan. The settlement boundary, which includes the site in the adopted plan, has been redrawn for the emerging Plan and no longer includes the site.
 Overall rating (Red/Amber/Green) The site is suitable and available 	
 The site is potentially suitable, and available. The site is not currently suitable, and available. Are there any known viability issues? Yes / No 	Potentially suitable, and available

• Conclusions	Assessment
	The site is available;
	The site is adjacent to the built-up area of
	Broomfield and is a mix of previously developed land
	and greenfield. It is adjacent to the main road and has
	the potential to connect to the cycle route which is
	proposed to the west, linking Broomfield with
	Chelmsford;
	The site is well located for local facilities, services,
	and public transport connections;
	The site forms part of the setting of the adjacent
	Grade II listed Broomfield Place, and is largely
	comprised of its former gardens. Development of the
	whole site is likely to have adverse impacts on the
	setting of the house, and the site is therefore more
Summary of justification for satisfy	suited to small-scale development, limiting the
rating	potential developable area. This may conflict with the landowner's proposals for the site, which suggest the
	intention is to develop at a relatively high density. Early
	engagement with the landowner is recommended to
	determine whether the site would be available for
	limited residential development and open space
	provision;
	The site's capacity for development is also limited
	by its landscape sensitivities. It is relatively exposed to
	view from the west, and at present this part of the
	village does not present a clear and defined edge to
	the agricultural land. Development of the whole site
	has the potential to change the character of the village
	as viewed from School Lane, Hollow Lane and the
	public footpaths which cross the fields to the west.

Site Details

Topic	Details
Site Reference / Name	BNP3 / Saxon Way
Site Address / Location	Saxon Way, Broomfield (Campions Farm/Roselawn Farm)
Gross Site Area (Hectares)	6.53
SHLAA/SHELAA Reference (if applicable)	Includes CFS212
SHLAA/SHELAA Conclusions (if applicable)	The site was found to perform well against suitability and availability criteria, but to have some achievability constraints. It was discounted due the being within the Green Wedge.
Existing land use	Grazing land, stabling and business uses.
Land use being considered, if known	Residential and open space
Development Capacity (Proposed by Landowner or SHLAA/HELAA)	80 dwellings
Site identification method / source	NP Call for Sites
Planning history (Live or previous planning applications/decisions)	No recent or relevant planning history.
Neighbouring uses	Agricultural, residential, community centre

Assessment of Suitability

Environmental Constraints

Indicator of Suitability	Assessment
Site is predominantly, or wholly, within or adjacent to the following statutory environmental designations: Yes / No / partly or adjacent Ancient Woodland Area of Outstanding Natural Beauty (AONB) Biosphere Reserve Local Nature Reserve (LNR) National Nature Reserve (INNR) National Park Ramsar Site Ramsar Site Site of Special Scientific Interest (SSSI)* Special Area of Conservation (SAC) Special Protection Area (SPA) Does the site fall within a SSSI Impact Risk Zone and would the proposed use/development trigger the requirement to consult Natural England?	No
Site is predominantly, or wholly, within or adjacent to the following non statutory environmental designations: Yes / No / partly or adjacent / Unknown	No
Site is predominantly, or wholly, within Flood Zones 2 or 3?	Low risk

Flood Zone 1: Low Risk	
Flood Zone 2: Medium Risk	
Flood Zone 3 (less or more vulnerable site	
use): Medium Risk	
Flood Zone 3 (highly vulnerable site use):	
High Risk	
Site is at risk of surface water flooding?	
- Less than 15% of the site is	
affected by medium or high risk of	
surface water flooding – Low Risk	Low risk
- >15% of the site is affected	LOW HOR
by medium or high risk of surface	
water flooding – Medium Risk	
Is the land classified as the best and most	
versatile agricultural land (Grades 1, 2 or	
3a)	Unknown
Yes / No / Unknown	
Site contains habitats with the potential to	
support priority species?	
Does the site contain local wildlife-rich	
habitats?	
Is the site part of:	
UK BAP Priority Habitat;	
a wider ecological network	
(including the hierarchy of	
international, national and locally	Yes - potential habitat for lapwing, turtle
designated sites of importance for	dove, arable and grassland assemblage
biodiversity);	farmland birds.
 wildlife corridors (and 	
stepping stones that connect	
them); and/or	
 an area identified by national and local partnerships for 	
habitat management,	
enhancement, restoration or	
creation?	
Yes / No / Unknown	
Site is predominantly, or wholly, within or	
adjacent to an Air Quality Management	No
Area (AQMA)	NO
Yes / No / Unknown	

Physical Constraints

Indicator of Suitability	Assessment
Is the site:	
Flat or relatively flat	Gently sloping from north to south
Gently sloping or uneven	Gently sloping from north to south
Steeply sloping	
Is there existing vehicle access to the	
site, or potential to create suitable	Yes
access?	les
Yes/No/Unknown	
Is there existing pedestrian/cycle access	
to the site, or potential to create suitable	
access?	
Pedestrian?	Yes
Yes/No/Unknown	
Cycle?	
Yes/No/Unknown	
Are there any Public Rights of Way	
(PRoW) crossing the site?	No
Yes / No / Unknown	
Are there any known Tree Preservation	
Orders on the site?	No
Yes / No / Unknown	
Are there veteran/ancient or other	
significant trees within or adjacent to the	
site? Are they owned by third parties?	
Significant trees?	
Yes, within / Yes, adjacent / No / Unknown	No significant or veteran/ancient trees.
Potentially veteran or ancient trees	No significant of veteralizationers trees.
present?	
Yes, within / Yes, adjacent / No / Unknown	
Owned by third parties?	
Yes / No / Unknown	
Is the site likely to be affected by ground	Unknown, although there is potential for
contamination?	contamination on the previously developed
Yes / No / Unknown	part of the site.
Is there any utilities infrastructure	Yes. Telecoms mast on eastern edge of
crossing the site i.e. power lines/pipe	site. Site is potentially crossed by
lines, or is the site in close proximity to	
hazardous installations?	underground high voltage power line
Yes / No / Unknown	(11,000 volts).

Indicator of Suitability	Assessment
Would development of the site result in a	
loss of social, amenity or community	No
value?	NO
Yes / No / Unknown	

Accessibility

What is the distance to the	Distance	Comments
following facilities	(metres)	
(measured from the edge		
of the site)?		
Town / local centre / shop	<400m	<400m
	400-1200m	
	>1200m	
Bus /Tram Stop	<400m	<400m
	400-800m	
	>800m	
Train station	<400m	>1200m
	400-1200m	
	>1200m	
Primary School	<400m	400-1200m
	400-1200m	
	>1200m	
Secondary School	<1600m	1600-3900m
	1600-3900m	
	>3900m	
Open Space / recreation		400-800m
facilities	<400m	
	400-800m	On-site provision is
	>800m	included in indicative
		development proposal
Cycle Route	<400m	400-800m
	400-800m	
	>800m	

Landscape and Visual Constraints

Indicator of Suitability Assessment Is the site low, medium or high sensitivity Medium sensitivity. The Landscape in terms of landscape? Appraisal identifies this part of the lower Chelmer Valley as playing an important role 13. Low sensitivity: the site has few or no in the setting of Broomfield, but suggests valued features, and/or valued features that the higher land south of Roselawn Farm that are less susceptible to development (proposed as open space) provides an and can accommodate change. opportunity for residential development 14. Medium sensitivity: the site has many which would be less exposed to the valued features, and/or valued features surrounding area. The lower-lying southern that are susceptible to development but could potentially accommodate some part of the site is similarly less visible from change with appropriate mitigation. view from the south and east. It is 15. High sensitivity: the site has highly recommended that development, valued features, and/or valued features particularly along the outer edge, is rural in that are highly susceptible to character. development. The site can accommodate minimal change. Is the site low, medium or high sensitivity in terms of visual amenity? Medium sensitivity. Parts of the site, including the previously developed land at 16. Low sensitivity: the site is visually the north, and the southern half of the field, enclosed and has low intervisibility with are reasonably enclosed and could the surrounding landscape, and/or it would not adversely impact any identified accommodate development with minimal views. impact on long-range views. The higher part 17. Medium sensitivity: the site is of the site, which covers the northern half of somewhat enclosed and has some the field, is highly visible from the south and intervisibility with the surrounding east across the Chelmer Valley and the landscape, and/or it may adversely potential visual impact means it is impact any identified views. potentially unsuitable for residential 18. High sensitivity: the site is visually open and has high intervisibility with the development. surrounding landscape, and/or it would adversely impact any recognised views.

Heritage Constraints

Indicator of Suitability	Assessment
Would the development of the site cause	
harm to a designated heritage asset or its setting?	
Directly impact and/or mitigation not possible	No
Some impact, and/or mitigation possible	
Limited or no impact or no requirement	
for mitigation	
Would the development of the site cause	Some impact, and/or mitigation possible.
harm to a non-designated heritage asset	The site includes an important Anglo-Saxon
or its setting?	burial site, although there are no visible
Directly impact and/or mitigation not	signs of the burial site or the archaeological
possible	excavation. The indicative proposals
Some impact, and/or mitigation possible	include preserving this part of the site as
Limited or no impact or no requirement	open space, with potential for interpretation
for mitigation	of the burial.

Planning Policy Constraints

Indicator of Suitability	Assessment
Is the site in the Green Belt?	No
Yes / No / Unknown	
Is the site allocated for a particular use	
(e.g. housing / employment) or	
designated as open space in the	No
adopted and / or emerging Local Plan?	
Yes / No / Unknown	
Are there any other relevant planning policies relating to the site?	CO3 – New Buildings and Structures Within the Green Wedge
Is the site:	
Greenfield	A mix of greenfield and previously developed
A mix of greenfield and previously	land
developed land	
Previously developed land?	

Indicator of Suitability	Assessment
Is the site within, adjacent to or outside the existing built up area? Within the existing built up area (infill)? Adjacent to and connected to the existing built up area? Outside and not connected to the existing built up area?	Adjacent to and connected to the existing built up area. Roselawn Farm is within the built-up area.
Is the site within, adjacent to or outside the existing settlement boundary (if one exists)? Within the existing settlement boundary? Adjacent to and connected to the existing settlement boundary? Outside and not connected to the existing settlement boundary?	Adjacent to and connected to the existing settlement boundary. In the emerging Local Plan, the farm at the north of the site would be included within the Chelmsford urban area.
Would development of the site result in neighbouring settlements merging into one another? Yes / No / Unknown	No
Is the size of the site large enough to significantly change the size and character of the existing settlement? Yes / No / Unknown	No

Assessment of Availability

Indicator of Availability	Assessment
Is the site available for development? Yes / No / Unknown.	Yes The site is promoted by the landowner during the Parish Council's Call for Sites.
Are there any known legal or ownership problems such as unresolved multiple ownerships, ransom strips, tenancies, or operational requirements of landowners? Yes / No / Unknown.	No. The site is promoted by a single landowner.
Is there a known time frame for availability? Available now / 0-5 years / 6-10 years / 11-15 years.	Available in 5 years.

Viability

Indicators of Viability	Assessment
	The promoter has not identified any barriers to development but has suggested this would be subject to a detailed review.
Is the site subject to any abnormal costs that could affect viability, such as demolition, land remediation or relocating utilities? Yes / No / Unknown. What evidence is available to support this judgement?	It is likely that the existing structures on the northern part of the site would need to be demolished in order to deliver residential development. There may also be potential ground contamination resulting from existing uses on this land. It is unclear if the telecoms mast along the eastern boundary would need to be relocated in order to accommodate the proposed development.

Conclusions

• Conclusions	Assessment
What is the expected development capacity of the site?	Landowner estimate: 80 homes
 What is the likely timeframe for development? (0-5/6-10/11-15/15+ years) 	• 6-10 years
Other key information	
 Overall rating (Red/Amber/Green) The site is suitable and available 	
• The site is potentially	The site is potentially suitable, and available within
suitable, and available.	5 years
The site is not currently	
suitable, and available.Are there any known viability	
issues? Yes / No	

• Conclusions	Assessment
	The site is available in 5 years;
	The site is adjacent to the built-up area and is a mix
	of previously developed land and agricultural land with
	medium landscape and visual amenity sensitivities.
	Development of the site has the potential to form an
	extension to the existing built-up area whilst making a
	limited contribution to coalescence between
	settlements. It has good access from the B1008 and
	development could enable the provision of cycle
	routes connecting Broomfield with Chelmsford as well
	as possible recreational access to the lower Chelmer
	Valley.
- Cummon of justification for	The site is well located for local facilities, services,
 Summary of justification for rating 	and public transport connections;
rading	The higher ground in the middle of the site is more
	visible the other parts of the site, and it is therefore
	more sensitive to change. Development should be
	located away from this area as much as possible in
	order to minimise visual impact.
	The site is within the Green Wedge proposed in the
	emerging Local Plan, and the type and scale of
	development is constrained by the requirements of
	emerging policy CO3. While there is potential for this
	site to be allocated in the Neighbourhood Plan,
	engagement with both Chelmsford City Council and
	the landowner is likely to be required in order to
	ascertain whether development would be supported.

Site Details

Topic	Details
Site Reference / Name	BNP4 / Land at Roselawn Farm
Site Address / Location	Land and buildings at Roselawn Farm, Broomfield, Essex, CM1 7AG
Gross Site Area (Hectares)	19.9
SHLAA/SHELAA Reference (if applicable)	N/A
SHLAA/SHELAA Conclusions (if applicable)	N/A
Existing land use	Agricultural, grazing, livery, commercial/business uses.
Land use being considered, if known	Residential and/or business uses with potential open space and wildlife/biodiversity habitat.
Development Capacity (Proposed by Landowner or SHLAA/HELAA)	Unknown
Site identification method / source	NP Call for Sites
Planning history (Live or previous planning applications/decisions)	No recent or relevant planning history.
Neighbouring uses	Agricultural, residential.

Assessment of Suitability

Environmental Constraints

Indicator of Suitability	Assessment
Site is predominantly, or wholly, within or adjacent to the following statutory environmental designations: Yes / No / partly or adjacent	No
Site is predominantly, or wholly, within or adjacent to the following non statutory environmental designations: Yes / No / partly or adjacent / Unknown Green Infrastructure Corridor Local Wildlife Site (LWS) Public Open Space Site of Importance for Nature Conservation (SINC) Nature Improvement Area Regionally Important Geological Site Other Site is predominantly, or wholly, within	No Medium Risk. Around 50% of the site is
Flood Zones 2 or 3?	within Flood Zones 2 and 3.

Flood Zone 1: Low Risk	
Flood Zone 2: Medium Risk	
Flood Zone 3 (less or more vulnerable site	
use): Medium Risk	
Flood Zone 3 (highly vulnerable site use):	
High Risk	
Site is at risk of surface water flooding? - Less than 15% of the site is affected by medium or high risk of surface water flooding – Low Risk - >15% of the site is affected by medium or high risk of surface	Low Risk. There are areas at low-medium risk of surface water flooding along the Chelmer – these parts of the site are also in Flood Zones 2 and 3.
water flooding – <mark>Medium Risk</mark>	
Is the land classified as the best and most versatile agricultural land (Grades 1, 2 or 3a) Yes / No / Unknown	Unknown
Site contains habitats with the potential to	
support priority species?	
Does the site contain local wildlife-rich	
habitats?	
Is the site part of: UK BAP Priority Habitat; a wider ecological network (including the hierarchy of international, national and locally designated sites of importance for biodiversity); wildlife corridors (and stepping stones that connect them); and/or an area identified by national and local partnerships for habitat management, enhancement, restoration or creation? Yes / No / Unknown	Yes. Most of the land in the Chelmer flood plain is within BAP Priority Habitat (Coastal and Floodplain Grazing Marsh) and the whole site is a potential habitat for lapwing.
Site is predominantly, or wholly, within or adjacent to an Air Quality Management Area (AQMA) Yes / No / Unknown	No

Physical Constraints

Indicator of Suitability	Assessment
Is the site:	
Flat or relatively flat	Conthy aloning
Gently sloping or uneven	Gently sloping.
Steeply sloping	
Is there existing vehicle access to the	
site, or potential to create suitable	Yes
access?	res
Yes/No/Unknown	
Is there existing pedestrian/cycle access	
to the site, or potential to create suitable	
access?	
Pedestrian?	Yes
Yes / No / Unknown	
Cycle?	
Yes/No/Unknown	
Are there any Public Rights of Way	
(PRoW) crossing the site?	No
Yes / No / Unknown	
Are there any known Tree Preservation	
Orders on the site?	No
Yes / No / Unknown	
Are there veteran/ancient or other	
significant trees within or adjacent to the	
site? Are they owned by third parties?	
Significant trees?	
Yes, within / Yes, adjacent / No / Unknown	No significant or ancient/veteran trees
Potentially veteran or ancient trees	present
present?	
Yes, within / Yes, adjacent / No / Unknown	
Owned by third parties?	
Yes / No / Unknown	
Is the site likely to be affected by ground	Unknown, although there is potential for
contamination?	contamination on the previously developed
Yes / No / Unknown	part of the site.
Is there any utilities infrastructure	
crossing the site i.e. power lines/pipe	Yes. Telecoms mast on western edge of
lines, or is the site in close proximity to	site.
hazardous installations?	Site.
Yes / No / Unknown	

Indicator of Suitability	Assessment
Would development of the site result in a	
loss of social, amenity or community	No
value?	NO
Yes / No / Unknown	

Accessibility

What is the distance to the	Distance	Comments
following facilities	(metres)	
(measured from the edge		
of the site)?		
Town / local centre / shop	<400m	<400m
	400-1200m	
	>1200m	
Bus /Tram Stop	<400m	<400m
	400-800m	
	>800m	
Train station	<400m	>1200m
	400-1200m	
	>1200m	
Primary School	<400m	400-1200m
	400-1200m	
	>1200m	
Secondary School	<1600m	1600-3900m
	1600-3900m	
	>3900m	
Open Space / recreation		400-800m
facilities	<400m	
	400-800m	On-site provision may be
	>800m	included in development
		proposals
Cycle Route	<400m	400-800m
	400-800m	
	>800m	

Landscape and Visual Constraints

Indicator of Suitability	Assessment
Is the site low, medium or high sensitivity in terms of landscape? 19. Low sensitivity: the site has few or no valued features, and/or valued features that are less susceptible to development and can accommodate change. 20. Medium sensitivity: the site has many valued features, and/or valued features that are susceptible to development but could potentially accommodate some change with appropriate mitigation. 21. High sensitivity: the site has highly valued features, and/or valued features that are highly susceptible to development. The site can accommodate minimal change.	High sensitivity. Most of the site is within the Chelmer flood plain, which is identified as being particularly sensitive to change in the Landscape Appraisal. There would be significant adverse impact on the landscape if development were to occur on the majority of the site, although limited development of Roselawn Farm would be unlikely to affect the surrounding landscape since it is relatively enclosed.
Is the site low, medium or high sensitivity in terms of visual amenity? 22. Low sensitivity: the site is visually enclosed and has low intervisibility with the surrounding landscape, and/or it would not adversely impact any identified views. 23. Medium sensitivity: the site is somewhat enclosed and has some intervisibility with the surrounding landscape, and/or it may adversely impact any identified views. 24. High sensitivity: the site is visually open and has high intervisibility with the surrounding landscape, and/or it would adversely impact any recognised views.	High sensitivity. The site is highly visible from across and up the Chelmer Valley, and development on most of the western and southern part of the site would have significant adverse effects on visual amenity, and would contribute to noticeable coalescence between existing built-up areas of Broomfield and Springfield (NE Chelmsford).

Heritage Constraints

Indicator of Suitability	Assessment
Would the development of the site cause	
harm to a designated heritage asset or its setting?	
Directly impact and/or mitigation not possible	Limited or no impact
Some impact, and/or mitigation possible	
Limited or no impact or no requirement	
for mitigation	
Would the development of the site cause	
harm to a non-designated heritage asset	
or its setting?	
Directly impact and/or mitigation not	Limited or no impact
possible	Limited of no impact
Some impact, and/or mitigation possible	
Limited or no impact or no requirement	
for mitigation	

Planning Policy Constraints

Indicator of Suitability	Assessment
Is the site in the Green Belt?	No
Yes / No / Unknown	NO
Is the site allocated for a particular use	
(e.g. housing / employment) or	
designated as open space in the	No
adopted and / or emerging Local Plan?	
Yes / No / Unknown	
Are there any other relevant planning policies relating to the site?	Policy CO3 – New Buildings and Structures in the Green Wedge
Is the site:	
Greenfield	A mix of greenfield and previously developed
A mix of greenfield and previously	land. The majority of the site is greenfield and
developed land	has not been previously developed.
Previously developed land?	

Indicator of Suitability	Assessment
Is the site within, adjacent to or outside the existing built up area? Within the existing built up area (infill)?	Adjacent to and connected to the existing built up area.
Adjacent to and connected to the existing built up area? Outside and not connected to the existing built up area?	Roselawn Farm is within the built-up area. The majority of the site is poorly connected to the built-up area.
Is the site within, adjacent to or outside the existing settlement boundary (if one exists)?	Adjacent to and connected to the existing settlement boundary.
Within the existing settlement boundary? Adjacent to and connected to the existing settlement boundary? Outside and not connected to the existing settlement boundary?	Only the farm in the northeast of the site is adjacent to the settlement boundary, although in the emerging Local Plan, the farm would be included within the Chelmsford urban area.
Would development of the site result in neighbouring settlements merging into one another? Yes / No / Unknown	Yes
Is the size of the site large enough to significantly change the size and character of the existing settlement? Yes / No / Unknown	Yes

Assessment of Availability

Indicator of Availability	Assessment
Is the site available for development? Yes / No / Unknown.	Yes The site is promoted by the landowner during the Parish Council's Call for Sites.
Are there any known legal or ownership problems such as unresolved multiple ownerships, ransom strips, tenancies, or operational requirements of landowners? Yes / No / Unknown.	No. The site is promoted by a single landowner.
Is there a known time frame for availability? Available now / 0-5 years / 6-10 years / 11-15 years.	Available now.

Viability

Indicators of Viability	Assessment
Is the site subject to any abnormal costs that could affect viability, such as demolition, land remediation or relocating utilities? Yes / No / Unknown. What evidence is available to support this judgement?	The promoter has not identified any viability issues at this stage. It is likely that the existing structures on the northern part of the site would need to be demolished in order to deliver residential development. There may also be potential ground contamination resulting from existing uses on this land. It is unclear if the telecoms mast along the western boundary would need
	to be relocated in order to accommodate development.

Conclusions

• Conclusions	Assessment
What is the expected development capacity of the site?	The landowner has not provided an estimate of capacity. While the density assumptions in the Local Plan suggest it could accommodate up to 300 homes on the land outside Flood Zones 2 and 3, this is unlikely to be acceptable given the potential landscape impacts.
 What is the likely timeframe for development? (0-5/6-10/11-15/15+ years) 	Unknown
Other key information	
 Overall rating (Red/Amber/Green) The site is suitable and available The site is potentially suitable, and available. The site is not currently suitable, and available. Are there any known viability issues? Yes / No 	Potentially suitable and available. Due to the landscape and flood risk issues on most of the site, the developable area is likely to be restricted to the previously developed land at Roselawn Farm, while the rest of the site is unsuitable for development.

• Conclusions	Assessment
	The site is available;
	The site is adjacent to the built-up area of
	Broomfield and is largely agricultural land with high
	landscape and visual amenity sensitivities. It contains
	a limited amount of previously developed land, which
	is relatively enclosed and suitable for residential or
	commercial development. The greenfield land is
	unlikely to be suitable for development due to the
	potential for coalescence;
	The site is poorly connected to the existing built-
	up area, and access routes would require upgrading to
	enable any substantial redevelopment.
	The site is well located for local facilities, services, and public transport appropriate.
Summary of justification for ration	and public transport connections;The eastern part of the site is in Flood Risk Zones 2
rating	and 3 and there is a risk of surface water flooding in
	this area. This has the potential to reduce the
	developable area by approximately 50%, and it is likely
	that any residential development would need to be
	located away from this part of the site;
	The site is within the Green Wedge proposed in the
	emerging Local Plan, and the type and scale of
	development is constrained by the requirements of
	emerging policy CO3. While there is potential for this
	site to be allocated in the Neighbourhood Plan,
	engagement with both Chelmsford City Council and
	the landowner is likely to be required in order to
	ascertain whether development would be supported.

Site Details

Topic	Details
Site Reference / Name	BNP5 / Land at Patching Hall Lane
Site Address / Location	Land to the north of 149 Patching Hall Lane, Chelmsford
Gross Site Area (Hectares)	8.46
SHLAA/SHELAA Reference (if applicable)	Includes 18SLAA07 and forms part of CFS183
SHLAA/SHELAA Conclusions (if applicable)	Site was found to be suitable, available and achievable.
Existing land use	Agricultural land
Land use being considered, if known	Residential with open space
Development Capacity (Proposed by Landowner or SHLAA/HELAA)	171 dwellings
Site identification method / source	NP Call for Sites
Planning history (Live or previous planning applications/decisions)	No recent or relevant planning history
Neighbouring uses	Residential, agricultural

Assessment of Suitability

Environmental Constraints

Indicator of Suitability	Assessment
Site is predominantly, or wholly, within or adjacent to the following statutory environmental designations: Yes / No / partly or adjacent Ancient Woodland Area of Outstanding Natural Beauty (AONB) Biosphere Reserve Local Nature Reserve (LNR) National Nature Reserve (NNR) National Park Ramsar Site Site of Special Scientific Interest (SSSI)* Special Area of Conservation (SAC) Special Protection Area (SPA) Does the site fall within a SSSI Impact Risk Zone and would the proposed	No
use/development trigger the requirement to consult Natural England? Site is predominantly, or wholly, within or adjacent to the following non statutory environmental designations: Yes / No / partly or adjacent / Unknown Green Infrastructure Corridor Local Wildlife Site (LWS) Public Open Space Site of Importance for Nature Conservation (SINC) Nature Improvement Area	No
 Regionally Important Geological Site Other Site is predominantly, or wholly, within Flood Zones 2 or 3? 	Low risk

EL 17 41 5::	<u> </u>
Flood Zone 1: Low Risk	
Flood Zone 2: Medium Risk	
Flood Zone 3 (less or more vulnerable site	
use): Medium Risk	
Flood Zone 3 (highly vulnerable site use):	
High Risk	
Site is at risk of surface water flooding? - Less than 15% of the site is affected by medium or high risk of surface water flooding – Low Risk - >15% of the site is affected by medium or high risk of surface water flooding – Medium Risk	Low risk. Environment Agency mapping shows the site is at low risk of surface water flooding, although the majority of the site is within a Critical Drainage Area identified by Essex County Council, indicating a potentially higher risk of surface water flooding. Mitigation is likely to be required for any development on this site.
Is the land classified as the best and most	Yes. Majority is Grade 2, with small areas of
versatile agricultural land (Grades 1, 2 or	Grade 3a along eastern and western
3a)	edges of site.
Yes / No / Unknown	eages of site.
Site contains habitats with the potential to	
support priority species?	
Does the site contain local wildlife-rich	
habitats?	
Is the site part of:	
 UK BAP Priority Habitat; 	
 a wider ecological network 	
(including the hierarchy of	
international, national and locally	Yes. Potential habitat for corn bunting and
designated sites of importance for	turtle dove.
biodiversity);wildlife corridors (and	3.5.5.5.5.5.5.5.5.5.5.5.5.5.5.5.5.5.5.5
stepping stones that connect	
them); and/or	
an area identified by	
national and local partnerships for	
habitat management,	
enhancement, restoration or	
creation? Yes / No / Unknown	
Site is predominantly, or wholly, within or	
adjacent to an Air Quality Management	No
Area (AQMA)	
Yes / No / Unknown	

Physical Constraints

Indicator of Suitability	Assessment	
Is the site:		
Flat or relatively flat	Flot	
Gently sloping or uneven	Flat	
Steeply sloping		
Is there existing vehicle access to the		
site, or potential to create suitable	Vac	
access?	Yes	
Yes/No/Unknown		
Is there existing pedestrian/cycle access		
to the site, or potential to create suitable		
access?		
Pedestrian?	Yes	
Yes/No/Unknown		
Cycle?		
Yes/No/Unknown		
Are there any Public Rights of Way	V D.I. ()	
(PRoW) crossing the site?	Yes. Public footpath crosses the centre of	
Yes / No / Unknown	the site from north to south.	
Are there any known Tree Preservation	No. There are TDOs adiscout in the court	
Orders on the site?	No. There are TPOs adjacent in the south	
Yes / No / Unknown	east corner of the site.	
Are there veteran/ancient or other		
significant trees within or adjacent to the		
site? Are they owned by third parties?		
Significant trees?		
Yes, within / Yes, adjacent / No / Unknown	No significant or ancient/veteran trees.	
Potentially veteran or ancient trees	No significant of ancient/veterall frees.	
present?		
Yes, within / Yes, adjacent / No / Unknown		
Owned by third parties?		
Yes / No / Unknown		
Is the site likely to be affected by ground		
contamination?	Unknown	
Yes / No / Unknown		
Is there any utilities infrastructure		
crossing the site i.e. power lines/pipe		
lines, or is the site in close proximity to	Unknown – none visible	
hazardous installations?		
Yes / No / Unknown		

Indicator of Suitability	Assessment
Would development of the site result in a	
loss of social, amenity or community	No
value?	NO
Yes / No / Unknown	

Accessibility

What is the distance to the	Distance	Comments
following facilities	(metres)	
(measured from the edge		
of the site)?		
Town / local centre / shop	<400m	400-1200m
	400-1200m	
	>1200m	
Bus /Tram Stop	<400m	<400m
	400-800m	
	>800m	
Train station	<400m	>1200m
	400-1200m	
	>1200m	
Primary School	<400m	400-1200m
	400-1200m	
	>1200m	
Secondary School	<1600m	<1600m
	1600-3900m	
	>3900m	
Open Space / recreation	<400m	<400m
facilities	400-800m	
	>800m	
Cycle Route	<400m	>800m
	400-800m	
	>800m	

Landscape and Visual Constraints

Indicator of Suitability	Assessment
Is the site low, medium or high sensitivity in terms of landscape? 25. Low sensitivity: the site has few or no valued features, and/or valued features that are less susceptible to development and can accommodate change. 26. Medium sensitivity: the site has many valued features, and/or valued features that are susceptible to development but could potentially accommodate some change with appropriate mitigation. 27. High sensitivity: the site has highly valued features, and/or valued features that are highly susceptible to development. The site can accommodate minimal change.	Low sensitivity. The Landscape Appraisal suggests the site has capacity for residential development associated with Chelmsford. It is relatively open, but with development underway on the land immediately to the west it will become more enclosed by housing which will reduce its landscape value.
Is the site low, medium or high sensitivity in terms of visual amenity? 28. Low sensitivity: the site is visually enclosed and has low intervisibility with the surrounding landscape, and/or it would not adversely impact any identified views. 29. Medium sensitivity: the site is somewhat enclosed and has some intervisibility with the surrounding landscape, and/or it may adversely impact any identified views. 30. High sensitivity: the site is visually open and has high intervisibility with the surrounding landscape, and/or it would adversely impact any recognised views.	Low sensitivity. Although the site is visible from across the surrounding landscape, including from the north-south footpath, its southern edge is already formed of residential development and it will soon be bounded on both the eastern and western side by new homes, minimising its visual amenity. It is unlikely that development would significantly alter inward views to the site.

Heritage Constraints

Indicator of Suitability	Assessment
Would the development of the site cause harm to a designated heritage asset or its setting? Directly impact and/or mitigation not possible Some impact, and/or mitigation possible Limited or no impact or no requirement for mitigation	Some impact, and/or mitigation possible. There are Grade II listed buildings adjacent to the south east and to the north west. Mitigation would be required to maintain separation between any new development the heritage assets so that their setting is preserved. This is particularly the case for Priors (to the north west) which currently sits in the middle of open fields – development should be designed to avoid a sense of enclosure of this farm complex.
Would the development of the site cause harm to a non-designated heritage asset or its setting? Directly impact and/or mitigation not possible Some impact, and/or mitigation possible Limited or no impact or no requirement for mitigation	Limited or no impact.

Planning Policy Constraints

Indicator of Suitability	Assessment
Is the site in the Green Belt?	No
Yes / No / Unknown	No
Is the site allocated for a particular use	
(e.g. housing / employment) or	
designated as open space in the	No
adopted and / or emerging Local Plan?	
Yes / No / Unknown	

Indicator of Suitability	Assessment
Are there any other relevant planning policies relating to the site?	 Adopted Policy DC2 – Managing Development in the Countryside Beyond the Metropolitan Green Belt Emerging Policy CO4 – New Buildings and Structures in the Rural Area
Is the site:	
Greenfield A mix of greenfield and previously developed land Previously developed land?	Greenfield
Is the site within, adjacent to or outside the existing built up area? Within the existing built up area (infill)? Adjacent to and connected to the existing built up area? Outside and not connected to the existing built up area?	Adjacent to and connected to the existing built up area.
Is the site within, adjacent to or outside the existing settlement boundary (if one exists)? Within the existing settlement boundary? Adjacent to and connected to the existing settlement boundary? Outside and not connected to the existing settlement boundary?	Adjacent to and connected to the existing settlement boundary
Would development of the site result in neighbouring settlements merging into one another? Yes / No / Unknown	No
Is the size of the site large enough to significantly change the size and character of the existing settlement? Yes / No / Unknown	No

Assessment of Availability

Indicator of Availability	Assessment
Is the site available for development? Yes / No / Unknown.	Yes The site is promoted by the landowner during the Parish Council's Call for Sites.
Are there any known legal or ownership problems such as unresolved multiple ownerships, ransom strips, tenancies, or operational requirements of landowners? Yes / No / Unknown.	No. The site is promoted by a single landowner.
Is there a known time frame for availability? Available now / 0-5 years / 6-10 years / 11-15 years.	Available now.

Viability

Indicators of Viability	Assessment
Is the site subject to any abnormal costs that could affect viability, such as demolition, land remediation or relocating utilities? Yes / No / Unknown. What evidence is available to support this judgement?	Unknown, but no obvious issues identified.

Conclusions

• Conclusions	Assessment
What is the expected development capacity of the site?	Landowner estimate: 171 homes
 What is the likely timeframe for development? (0-5/6-10/11-15/15+ years) 	6-10 years based on quantum of development proposed and immediate availability of site.
Other key information	N/A
 Overall rating (Red/Amber/Green) The site is suitable and available 	
The site is potentially suitable, and available.	Suitable and available
 The site is not currently suitable, and available. Are there any known viability issues? Yes / No 	

• Conclusions	Assessment
• Summary of justification for rating	 The site is available; The site is agricultural land adjacent to the built-up area of Chelmsford, and development at this location has the potential to form a defined edge to the urban area. Once the development which is underway to the west is complete, this site will be inset from the northern edge of the city, and it would be suitable for infilling; The site is well located for local facilities, services, and public transport connections; While the site is suitable for development, care would need to be taken to minimise impacts on the nearby listed buildings and Scot's Green so that their setting and special character is preserved; The proposals which accompany the site submission suggest a single point of access will be established from Patching Hall Lane, which appears unsuitable for a development of this size. It is recommended that policies for the site, if allocated, specify minimum requirements for access.

THIS PAGE IS INTENTIONALLY LEFT BLANK

